THE BOARD OF SUPERVISORS OF THE COUNTY OF STANISLAUS ACTION AGENDA SHIMMARY

DEPT: Parks and Recreation	BOARD AGENDA # *B-2
Urgent ┌── Routine 📺 📈 🗸	AGENDA DATE April 21, 2015
CEO Concurs with Recommendation YES (Information Attached)	4/5 Vote Required YES NO
SUBJECT:	
Approval to Amend the Agreement with Modesto Irrigation E Modesto Reservoir for Recreational Purposes	District to Lease Property Surrounding
STAFF RECOMMENDATIONS:	
Authorize the Chairman of the Board of Supervisors to sign Modesto Irrigation District, which expires on August 11, 203-Reservoir for recreational purposes.	_
FISCAL IMPACT: There is no cost associated with amending the lease agreen	nent with the Modesto Irrigation District.
BOARD ACTION AS FOLLOWS:	
	No . 2015-154
On motion of Supervisor Chiesa , Section and approved by the following vote, Ayes: Supervisors: O'Brien, Chiesa, Monteith, De Martini, and Chaeses: Supervisors: None Excused or Absent: Supervisors: None Abstaining: Supervisor: None 1) X Approved as recommended 2) Denied	irman Withrow
3) Approved as amended	
4) Other:	

ATTEST: ELIZABETH A. KIN

ELIZABETH A. KING, Assistant Clerk

File No.

Approval to Amend the Agreement with Modesto Irrigation District to Lease Property Surrounding Modesto Reservoir for Recreational Purposes

DISCUSSION:

Modesto Reservoir is located on Reservoir Road, off of State Route 132, just a few miles east of Waterford. This regional park offers approximately 3,240 acres of land and approximately 2,800 acres of water for recreation and camping. The property surrounding the reservoir is owned by Modesto Irrigation District (MID), the County and private property owners. Facilities include approximately 150 full hook-up campsites, undeveloped camping areas, marina, restrooms, picnic shelter, barbeques, picnic tables, archery range, and slalom ski course and radio control glider airplane field.

On January 8, 1985, Stanislaus County entered into a 25-year lease agreement with MID for the purpose of providing recreational opportunities at Modesto Reservoir. On August 11, 2009, the Chairman of the Board of Supervisors was authorized to sign a new 25-year agreement with MID, through August 11, 2034.

Recently the County became aware that a portion of Assessor's Parcel Number 008-004-010, which is part of the lease agreement, is surplus property that is not needed by the Parks Department for buffer area surrounding the reservoir. Specifically, approximately 5.9 acres which is beyond an existing fence line, is surplus to what is needed by staff for access purposes. MID revised the legal description and maps of the leased area so that an amendment to the lease could be prepared. These documents are included as Exhibits A, B, and C.

POLICY ISSUE:

This action is consistent with the Board's priorities of a Safe Community, A Healthy Community, A Well Planned Infrastructure System, and the Efficient Delivery of Public Services by promoting a safe and healthy environmental and improving the quality of life in Stanislaus County.

STAFFING IMPACTS:

There are no staffing impacts associated with amending this lease agreement.

CONTACT PERSON:

Jami Aggers, Director of Parks & Recreation Telephone: 209-525-6770

ATTACHMENTS:

- 1. Exhibit A: Revised Legal Description
- 2. Exhibit B: Revised Map of the Leased Area
- 3. Exhibit C: Map of the Modified Parcel in the Leased Area
- 4. Amendment to the Lease of Real Property

EXHIBIT "A"

1	
2 3 4	Legal Description for Parks and Recreation Agreement
5	Being a portion of that certain real property belonging to Modesto Irrigation District lying in
6	Sections 8, 15, 16, 17, 20, 21, 22, 23, 27 and 28, Township 3 South, Range 12 East, Mount
7	Diablo Base and Meridian, County of Stanislaus, State of California, more
8	particularly described as follows:
9	
10	Beginning at a point on the West Section line of Section 20, Township 3 South, Range 12 East,
11	M.D.B.& M., North 00° 17'26" West 1218.3 feet from the South West Section corner of said
12	Section; thence South 73°52' East 165 feet; thence South 51°44' East 132 feet; thence
13	North 76°34' East 126 feet; thence North 13°26' West 544 feet; thence North 04°29' West
14	332 feet; thence North 00°13' West 239 feet; thence North 01°08' East 201 feet; thence
15	North 09°35' East 148 feet; thence North 04°21' West 124 feet; thence North 08°24' West
16	660 feet to a point distant 2000.00 feet south of the North line of Section 20; thence
17	South 89°29'05" East, distant 2000.00 feet South of and parallel with the North line of said
18	Section 20, a distance of 230 feet, more or less, to a point on the 211.4 feet contour on the East
19	Face of Dam No. 1 of the Modesto Reservoir (formerly known as Dallas Warner Reservoir);
20	thence Southerly, Southeasterly and Easterly along said contour to a point distant 2500 feet East
21	of the West line of said Section 20; thence South 00°17'26" East, distant 2500 feet East of, and
22	parallel with the West line of said Section 20, a distance of approximately 800 feet to a point;
23	thence along the property line of the Modesto Irrigation District: North 76° 01' East 653.52 feet;
24	thence North 64° 53' East 396 feet; thence North 44° 50' East 1056 feet; thence North 88° 34'
25	East to the point of intersection of this course with the West 1/4 1/4 Section line of Section 21,
26	Township 3 South, Range 12 East, M.D.B& M.; thence North along said 1/4 1/4 Section line to
27	its point of intersection with the 211.4 feet contour around the Modesto Reservoir, the elevation
28	of the 211.4 feet contour referred to here and subsequently are based on U. S. Coast and
29	Geodetic datum, Elevation of B.M. No. T679-1943 being 215.019 feet above sea level; thence in
30	a general Easterly direction along said contour to its point of intersection with a line 1600 feet
31	West of and parallel with the East Section Line of said Section 21, said point of intersection

- being on or near the East West 1/4 Section line of said Section 21; thence to a point on said 1/4
- 2 Section line 1600 feet West of the East 1/4 Section corner of said Section; thence East to the
- 3 South West corner of the Southeast 1/4 of the Northeast 1/4 of said Section 21; thence North
- 4 along the East 1/4 1/4 Section line of said Section 21 to its point of intersection with the 211.4
- 5 feet contour; thence in a general Easterly and Southerly direction along said contour to a point;
- 6 thence North 56°00' West to a point which is approximately 1020 feet North of the South
- 7 Section line of said Section 21 and 1130 feet West of the East Section line of said Section 21;
- 8 thence South 37° 42' West 300 feet; thence South 1° 17' West 300 feet; thence
- 9 South 51°43' East 545 feet; thence South 45° 43' East 1259 feet to a point on the Section line
- 10 common to Sections 27 and 28, Township 3 South, Range 12 East, M.D.B.& M.,
- North 0° 35' West 1852 feet from the 1/4 Section corner common to said Sections 27 and 28;
- thence South 68° 05' East 1422.9 feet to the East boundary of the West 1/2 of the Northwest 1/4
- of said Section 27; thence continue South 68° 05' East 347.8 feet; thence South 61°17' East to a
- point on the West line of the East 1/2 of the East 1/2 of the Northwest 1/4 of said Section 27;
- thence North along said West line of the East 1/2 of the East 1/2 of the Northwest 1/4 to its point
- of intersection with the 211.4 feet contour; thence in a general Easterly direction along said
- 17 contour to its point of intersection with the North-South 1/4 Section line of said Section 27;
- thence South along said 1/4 Section line to a point 660 feet North of the interior 1/4 Section
- corner of said Section 27; thence, East parallel with and 660 feet North of the East West 1/4
- Section line of said Section 27 a distance of 330 feet; thence North, parallel with and 330 feet
- East of the North-South 1/4 Section line of said Section 27, to a point of intersection with the
- 22 211.4 feet contour; thence in a general Easterly direction along said contour to its point of
- 23 intersection with a line 100 feet Westerly from and parallel with the center line of the inlet canal
- 24 to Modesto Reservoir; thence in a general Southerly and Easterly direction along said line,
- 25 parallel with and 100 feet distant Westerly and Southerly from the center line of said inlet canal,
- 26 to its point of intersection with the South line of the Northeast 1/4 of the Southeast 1/4 of the
- Northeast 1/4 of said Section 27; thence West to the South West corner of said Northeast 1/4 of
- 28 the Southeast 1/4 of the Northeast 1/4; thence South to the Southeast corner of the Southwest 1/4
- of the Southeast 1/4 of the Northeast 1/4 of said Section 27; thence East along the East West 1/4
- 30 Section line of said Section 27 to the East 1/4 Section corner of said Section 27; thence North
- 31 along the East Section line of said Section 27 to its intersection with the 211.4 feet contour along

- 1 the northerly side of the Modesto Irrigation District Inlet canal to Modesto Reservoir; thence 2 Northerly, Easterly and Westerly along said contour line or a line 100 feet Easterly from and 3 parallel with the center line of said Inlet Canal, whichever line is farther from said centerline, to 4 its point of intersection with the North Section line of Section 27, Township 3 South, Range 12 5 East, M.D.B.& M., approximately 200 feet East of the North 1/4 Section corner of said Section; 6 thence West to said 1/4 Section corner; thence North approximately 30 feet along the North 7 South 1/4 Section line of Section 22, Township 3 South, Range 12 East, M.D.B.& M., to its 8 point of intersection with the 211.4 feet contour; thence Westerly and Northerly along said 9 contour line to its point of intersection with said North South 1/4 Section line of Section 22; 10 thence North to the North West corner of the Southwest 1/4 of the Southwest 1/4 of the 11 Southeast 1/4 of said Section 22; thence East along the North line of said Southwest 1/4 of the 12 Southwest 1/4 of the Southeast 1/4 of Section 22 to its point of intersection with the 211.4 feet 13 contour; thence in a general North Easterly direction along said contour to its point of 14 intersection with the West line of the Southeast 1/4 of the Northeast 1/4 of the Southeast 1/4 of 15 said Section 22; thence North to the Northwest corner of said Southeast 1/4 of the Northeast 1/4 16 of the Southeast 1/4 of Section 22; thence East along the North line of said Southeast 1/4 of the 17 Northeast 1/4 of the Southeast 1/4 to its point of intersection with the 211.4 feet contour; thence 18 in a general Easterly direction along said contour to its point of intersection with a line 500 feet 19 East of and parallel with the West Section line of Section 23, Township 3 South, Range 12 East, 20 M.D.B.& M; thence South along this last described line to its point of intersection with the South 21 line of the Northwest 1/4 of the Northwest 1/4 of the Southwest 1/4 of said Section 23; thence 22 East to the Southeast corner of said Northwest 1/4 of the Northwest 1/4 of the Southwest 1/4; 23 thence North along the East line of said Northwest 1/4 of the Northwest 1/4 of the Southwest 1/4 24 to a point distant 482.79 feet south of the Northeast corner of the Southwest 1/4 of the Southwest 25 1/4 of the Northwest 1/4 of said Section 23; thence Northwesterly to a point on the West line of 26 said Section 23, said point being distant 290.47 feet south of the Northwest corner of said 27 Southwest 1/4 of the Southwest 1/4 of the Northwest 1/4; thence South along the West line of 28 said Section 23 to its point of intersection with the 211.4 feet contour; thence in a general 29 Westerly and Northerly direction along said contour to its point of intersection with a line 1100
- 31 M.D.B.& M.; thence North along this last described line, 1100 feet West of and parallel with the

feet West of and parallel with the East line of Section 21, Township 3 South, Range 12 East,

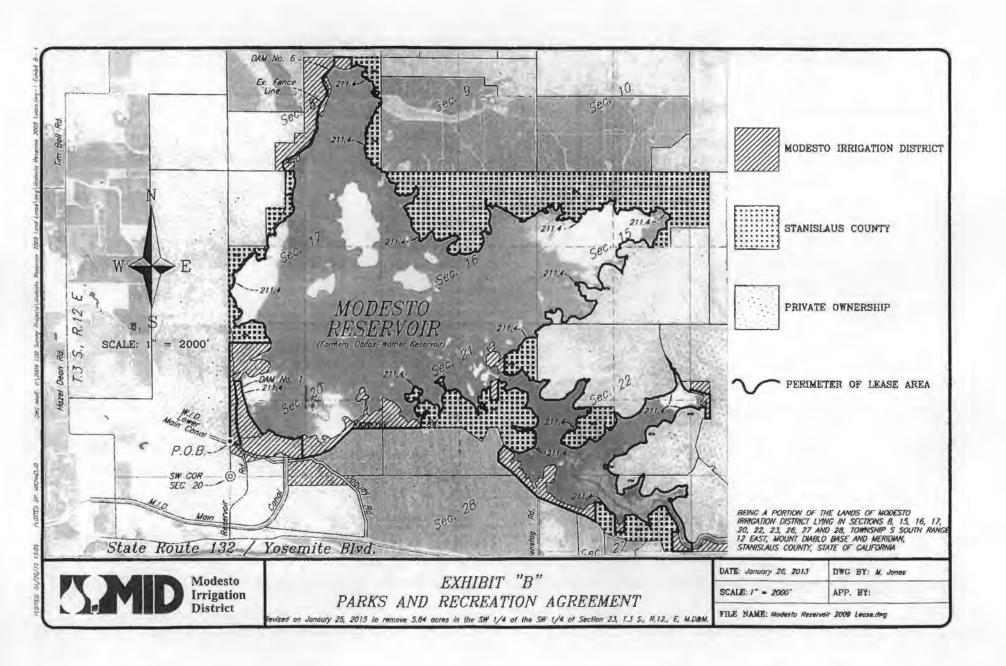
- 1 East line of said Section 21 to its Northerly point of intersection with the 211.4 feet contour;
- 2 thence in a general Northeasterly direction along said 211.4 feet contour to its point of
- 3 intersection with the East West 1/4 section line of Section 15, Township 3 South, Range 12 East,
- 4 M.D.B.& M., approximately 1150 feet East of the interior 1/4 Section corner of said Section 15;
- 5 thence East along the said East West 1/4 section line to its Easterly intersection with the 211.4
- 6 feet contour; thence in a general Easterly, North and Westerly direction along said 211.4 feet
- 7 contour to its point of intersection with the North Section line of Section 16, Township 3 South,
- 8 Range 12 East, M.D.B.& M.; thence West along the North line of said Section 16 to the
- 9 Northwest corner of said Section; thence North along the East section line of Section 8,
- Township 3 South, Range 12 East M.D.B.& M., to its point of intersection with the 211.4 feet
- 11 contour; thence in a general Westerly and Northerly direction along said 211.4 feet contour to its
- point of intersection with the East section line of said Section 8 approximately 2100 feet North of
- the Southeast corner of said Section; thence North along said East section line of said Section 8
- 14 to its Northerly point of intersection with the 211.4 feet contour; thence in a general Northerly
- and Westerly direction along said 211.4 feet contour to its point of intersection with a line that
- extends Southerly, at right angles to the North 1/4 1/4 section line of said Section 8, at a point
- that is 990 feet West of the Northeast corner of the Southeast 1/4 of the Northeast 1/4 of said
- 18 Section 8; thence North to the said point on the North 1/4 1/4 Section line of said Section 8, 990
- 19 feet West of the said Northeast corner of the Southeast 1/4 of the Northeast 1/4 of said Section 8;
- 20 thence West along the North 1/4 1/4 section line of said Section 8 to a point distant 1600 feet
- 21 west of said Northeast corner of the Southeast 1/4 of the Northeast 1/4 of said Section 8; thence
- south, at right angles to the North 1/4 1/4 section line of said Section 8, approximately 256 feet
- 23 to a point of intersection with the Northeasterly projection of the Northwesterly line of the edge
- of the road at Dam No. 6; thence South 40°10'47" West, along the projection of and the
- Northwesterly line of said edge road, a distance of 647 feet to a point on a fence line of the
- 26 existing corral; thence
- 27 South 40°26'46" East, along the corral fence, a distance of 97 feet to an angle point in said corral
- 28 fence; thence South 47°47'52" West, along said corral fence, a distance of 61 feet to an angle
- 29 point in said corral fence; thence southerly along the existing fence line and along the westerly
- 30 edge of a road the following 19 courses:
- 31 1) South 24°55'16" East 402 feet;

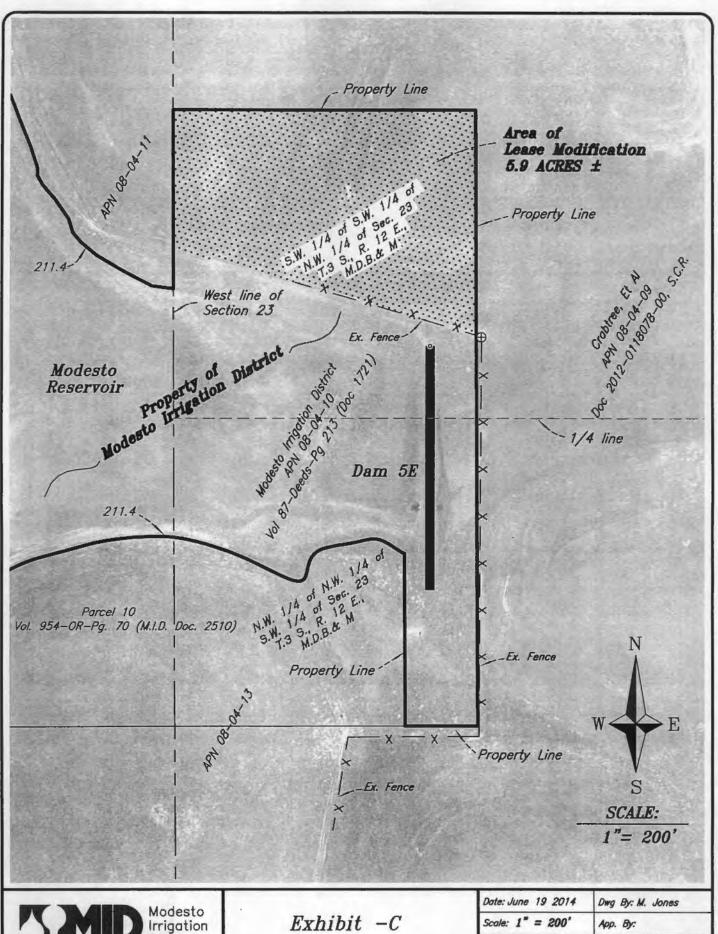
- 1 2) South 22°23'23" West 145.4 feet;
- 2 3) South 34°02'52" West 407.4 feet;
- 3 4) South 12°29'29" West 518.7 feet;
- 4 5) South 00°37'00" West 247.4 feet;
- 5 6) South 06°19'07" West 66 feet;
- 6 7) South 19°26'37" West 61.3 feet;
- 7 8) South 23°22'42" West 419.3 feet;
- 8 9) South 32°51'41" West 83.6 feet;
- 9 10) South 46°13'04" West 87.6 feet;
- 10 11) South 52°30'10" West 116.1 feet;
- 11 12) South 52°03'19" West 350.5 feet;
- 12 13) South 58°49'49" West 112.8 feet;
- 13 14) South 65°27'54" West 336.1 feet;
- 14 15) South 51°19'02" West 69.4 feet;
- 15 16) South 23°01'20" West 69.4 feet;
- 16 17) South 02°25'40" East 116.4 feet;
- 17 18) South 25°01'57" East 116.4 feet;
- 18 19) South 23°23'00" East 61.7 feet to a point on a point on the South section line of said
- 19 Section 8; thence East, along the South section line of said Section 8, to its point of intersection
- with the 211.4 feet contour; thence in a general Southerly direction along said 211.4 feet contour
- 21 to its point of intersection with the West line of the Southeast 1/4 of the Northwest 1/4 of Section
- 22 17, Township 3 South, Range 12 East, M.D.B.& M.; thence South along this last described line
- 23 to its Southerly point of intersection with the 211.4 feet contour; thence in a general
- 24 Southwesterly direction along said 211.4 feet contour to its point of intersection with the West
- 25 section line of Said Section 17; thence South along said West section line of said. Section 17 to
- 26 its Southerly point of intersection with the 211.4 feet contour; thence in a general Southeasterly
- 27 direction along said 211.4 feet contour to its point of intersection with the East West line through
- 28 the center of the North 1/2 of the Northwest 1/4 of Section 20, Township 3 South, Range 12
- East, M.D.B.& M.; thence West along the said line East and West through the center of the
- North half of the Northwest 1/4 of said Section 20 to its point of intersection with the West

- section line of said. Section 20; thence South 00°17'26" East, along the West section line of
- 2 Section 20 of said Township and Range, a distance of 3454.9 feet to the Point of Beginning.

34 END DESCRIPTION

- 6 Revised January 26, 2015 to remove 5.84 acres situate in the SW 1/4 of the SW 1/4 of the NW 1/4 of
- 7 Section 23, Township 3 South, Range 12 East, Mount Diablo Meridian.





Modesto Irrigation District

File Name: APN 08-04-10 Encroachment Exhib

AMENDMENT TO THE LEASE OF REAL PROPERTY FOR PARK AND RECREATIONAL PURPOSES

BY AND BETWEEN COUNTY OF STANISLAUS AND MODESTO IRRIGATION DISTRICT

This Amendment to the Lease of Real Property for Park and Recreational Purposes ("Amendment") between the County of Stanislaus, (hereinafter "County"), a political subdivision of the State of California, and Modesto Irrigation District, a California irrigation district ("District"), is dated as of <u>March 14</u>, , 20 17.

RECITALS

- A. Modesto Irrigation District and Stanislaus County entered into that certain Lease of Real Property for Park and Recreation Purposes, executed August 11, 2009 (the "Lease").
- B. County desires to modify the Lease and to remove a portion of APN 008-004-010 from the "Premises" as specified in the Lease.
- C. District is willing to permit the County to relinquish the use of that portion of APN 008-004-010 from the Lease under certain terms and conditions.
- D. District and County desire to enter into this Amendment in order to amend the Lease as provided herein.

AGREEMENT

NOW, THEREFORE, in consideration of the mutual covenants contained herein and for other good and valuable consideration, the receipt and sufficiency of which is hereby acknowledged, the parties hereto agree as follows:

- 1. The Recitals stated above are true and correct and are incorporated herein as though fully set forth in this Amendment.
- 2. County relinquishes all use of a portion of APN 008-004-010 as shown in Exhibit "C" attached hereto for its Parks and Recreation Purposes.
- 3. Exhibits "A" and "B" attached to this Amendment shall replace in full the Exhibits "A" and "B" to the Lease, and are hereby incorporated into and made a part of the Lease. Said Exhibits "A" and "B" attached to this Amendment shall become the Premises for all purposes under the Lease, including for use by the County for its Parks and Recreation operation. Upon execution of this Amendment, the attached Exhibits "A" and "B" shall become effective and

binding as to the parties and shall supersede and control with respect to any inconsistencies or contradictions between the attached Exhibits "A and "B" and any prior Exhibits to the Lease.

4. Other than any defined terms established by way of this Amendment, all defined terms used herein shall have the same meaning as set forth in the Lease. Except as modified by the terms of this Amendment, the provisions of the Lease shall remain unchanged, in full force and effect and binding upon the parties thereto.

IN WITNESS WHEREOF, the parties have caused this Second Amendment to be executed as of the date first above written.

MODESTO IRRIGATION DISTRICT

COUNTY OF STANISLAUS

Roger Van Hert General Manager

Terrance Withrow, Chair Board of Supervisors

Approved to Content:

Jami Aggers, Director Parks and Kecreation

APPROVED AS TO FORMI STANISLAUS COUNTY COUNSEL

BY



RESOLUTION 2017-16

OWNERSHIP BOUNDARY REALIGNMENTS AT MODESTO RESERVOIR; REAL ESTATE PURCHASE CONTRACTS BETWEEN THE MODESTO IRRIGATION DISTRICT AND B&J CRABTREE, 1997 TRUST, WARNER GULCH L.P.

WHEREAS, the District desires that its landholdings have property boundaries that are well defined and that enhance the value and utility of the lands for District purposes; and

WHEREAS, the District has identified certain landholdings in the area of Modesto Reservoir that would benefit from having boundaries rationalized and defined using modern surveying techniques, which landholdings include an area leased to Stanislaus County for park and recreation purposes; and

WHEREAS, the proposed realignment of ownership boundaries will result in the District selling a net amount of approximately 11.503 acres of land to adjoining landowners at appraised market value; and

WHEREAS, Stanislaus County has executed the associated lease amendment and the adjoining landowners have agreed to the terms of sale; and

WHEREAS, the District has prepared a review of the proposed actions as lead agency under the California Environmental Quality Act; and

WHEREAS, on February 11, 2017, the District filed and posted the Initial Study/Mitigated Negative Declaration and Public Notice which included notice of availability at the District's office; and

WHEREAS, the Board of Directors of the Modesto Irrigation District has considered the Initial Study/Mitigated Negative Declaration, and comments on the Initial Study/Mitigated Negative Declaration, and finds on the basis of the record as a whole that there is no substantial evidence that the proposed ownership boundary realignments and associated actions, including the amendment to lease agreement by and between Stanislaus County and the Modesto Irrigation District, would have a significant effect on the environment.

NOW, THEREFORE, BE IT RESOLVED by the Board of Directors of the Modesto Irrigation District, as follows:

- 1) The Board of Directors of the Modesto Irrigation District ("Board") approves a Mitigated Negative Declaration for Proposed Ownership Boundary Realignments at Modesto Reservoir.
- 2) The Board authorizes the General Manager to execute an Amendment to the Lease of Real Property for Park and Recreational Purposes between the County of Stanislaus and Modesto Irrigation District.
- 3) The Board authorizes the President and Secretary to execute the Purchase and Sale Agreement and Joint Escrow Instructions (on file in the District Secretary's office) and all associated escrow documents between Modesto Irrigation District and B&J Crabtree, 1997

Trust for the sale of approximately 4.05 acres of vacant land known as Assessor's Parcel Number 008-008-001.

4) The Board authorizes the President and Secretary to execute the Purchase and Sale Agreement and Joint Escrow Instructions (on file in the District Secretary's office) and all associated escrow documents between Modesto Irrigation District and Warner Gulch L.P. for the sale of portions of four parcels totaling approximately 7.453 acres of vacant land commonly referred to as Assessor's Parcel Numbers 008-004-007, 008-007-008, 008-007-007 and 008-004-010.

Moved by Director Campbell, seconded by Director Wenger, that the foregoing resolution be adopted.

The following vote was had:

Ayes:

Directors Blom, Byrd, Campbell, Mensinger and Wenger

Noes:

Director None

Absent:

Director None

The President declared the resolution adopted.

000

I, Angela Cartisano, Board Secretary of the Modesto Irrigation District, do hereby CERTIFY that the foregoing is a full, true and correct copy of a resolution duly adopted at a regular meeting of said Board of Directors held the fourteenth day of March 2017.

Board Secretary of the Modesto Irrigation District **EXHIBIT "A"**

2 3 4	Legal Description for Parks and Recreation Agreement
5	Being a portion of that certain real property belonging to Modesto Irrigation District lying in
6	Sections 8, 15, 16, 17, 20, 21, 22, 23, 27 and 28, Township 3 South, Range 12 East, Mount
7	Diablo Base and Meridian, County of Stanislaus, State of California, more
8	particularly described as follows:
9	
10	Beginning at a point on the West Section line of Section 20, Township 3 South, Range 12 East,
11	M.D.B.& M., North 00° 17'26" West 1218.3 feet from the South West Section corner of said
12	Section; thence South 73°52' East 165 feet; thence South 51°44' East 132 feet; thence
13	North 76°34' East 126 feet; thence North 13°26' West 544 feet; thence North 04°29' West
14	332 feet; thence North 00°13' West 239 feet; thence North 01°08' East 201 feet; thence
15	North 09°35' East 148 feet; thence North 04°21' West 124 feet; thence North 08°24' West
16	660 feet to a point distant 2000.00 feet south of the North line of Section 20; thence
17	South 89°29'05" East, distant 2000.00 feet South of and parallel with the North line of said
18	Section 20, a distance of 230 feet, more or less, to a point on the 211.4 feet contour on the East
19	Face of Dam No. 1 of the Modesto Reservoir (formerly known as Dallas Warner Reservoir);
20	thence Southerly, Southeasterly and Easterly along said contour to a point distant 2500 feet East
21	of the West line of said Section 20; thence South 00°17'26" East, distant 2500 feet East of, and
22	parallel with the West line of said Section 20, a distance of approximately 800 feet to a point;
23	thence along the property line of the Modesto Irrigation District: North 76° 01' East 653.52 feet;
24	thence North 64° 53' East 396 feet; thence North 44° 50' East 1056 feet; thence North 88° 34'
25	East to the point of intersection of this course with the West 1/4 1/4 Section line of Section 21,
26	Township 3 South, Range 12 East, M.D.B& M.; thence North along said 1/4 1/4 Section line to
27	its point of intersection with the 211.4 feet contour around the Modesto Reservoir, the elevation
28	of the 211.4 feet contour referred to here and subsequently are based on U. S. Coast and
29	Geodetic datum, Elevation of B.M. No. T679-1943 being 215.019 feet above sea level; thence in
30	a general Easterly direction along said contour to its point of intersection with a line 1600 feet
31	West of and parallel with the East Section Line of said Section 21, said point of intersection

- being on or near the East West 1/4 Section line of said Section 21; thence to a point on said 1/4
- 2 Section line 1600 feet West of the East 1/4 Section corner of said Section; thence East to the
- 3 South West corner of the Southeast 1/4 of the Northeast 1/4 of said Section 21; thence North
- 4 along the East 1/4 1/4 Section line of said Section 21 to its point of intersection with the 211.4
- 5 feet contour; thence in a general Easterly and Southerly direction along said contour to a point;
- 6 thence North 56°00' West to a point which is approximately 1020 feet North of the South
- 7 Section line of said Section 21 and 1130 feet West of the East Section line of said Section 21;
- 8 thence South 37° 42' West 300 feet; thence South 1° 17' West 300 feet; thence
- 9 South 51°43' East 545 feet; thence South 45° 43' East 1259 feet to a point on the Section line
- common to Sections 27 and 28, Township 3 South, Range 12 East, M.D.B.& M.,
- North 0° 35' West 1852 feet from the 1/4 Section corner common to said Sections 27 and 28;
- thence South 68° 05' East 1422.9 feet to the East boundary of the West 1/2 of the Northwest 1/4
- of said Section 27; thence continue South 68° 05' East 347.8 feet; thence South 61°17' East to a
- point on the West line of the East 1/2 of the East 1/2 of the Northwest 1/4 of said Section 27;
- thence North along said West line of the East 1/2 of the East 1/2 of the Northwest 1/4 to its point
- of intersection with the 211.4 feet contour; thence in a general Easterly direction along said
- contour to its point of intersection with the North-South 1/4 Section line of said Section 27;
- thence South along said 1/4 Section line to a point 660 feet North of the interior 1/4 Section
- corner of said Section 27; thence, East parallel with and 660 feet North of the East West 1/4
- Section line of said Section 27 a distance of 330 feet; thence North, parallel with and 330 feet
- East of the North-South 1/4 Section line of said Section 27, to a point of intersection with the
- 22 211.4 feet contour; thence in a general Easterly direction along said contour to its point of
- 23 intersection with a line 100 feet Westerly from and parallel with the center line of the inlet canal
- 24 to Modesto Reservoir; thence in a general Southerly and Easterly direction along said line,
- 25 parallel with and 100 feet distant Westerly and Southerly from the center line of said inlet canal,
- 26 to its point of intersection with the South line of the Northeast 1/4 of the Southeast 1/4 of the
- Northeast 1/4 of said Section 27; thence West to the South West corner of said Northeast 1/4 of
- 28 the Southeast 1/4 of the Northeast 1/4; thence South to the Southeast corner of the Southwest 1/4
- of the Southeast 1/4 of the Northeast 1/4 of said Section 27; thence East along the East West 1/4
- 30 Section line of said Section 27 to the East 1/4 Section corner of said Section 27; thence North
- 31 along the East Section line of said Section 27 to its intersection with the 211.4 feet contour along

1 the northerly side of the Modesto Irrigation District Inlet canal to Modesto Reservoir; thence 2 Northerly, Easterly and Westerly along said contour line or a line 100 feet Easterly from and 3 parallel with the center line of said Inlet Canal, whichever line is farther from said centerline, to 4 its point of intersection with the North Section line of Section 27, Township 3 South, Range 12 5 East, M.D.B.& M., approximately 200 feet East of the North 1/4 Section corner of said Section; 6 thence West to said 1/4 Section corner; thence North approximately 30 feet along the North 7 South 1/4 Section line of Section 22, Township 3 South, Range 12 East, M.D.B.& M., to its 8 point of intersection with the 211.4 feet contour; thence Westerly and Northerly along said 9 contour line to its point of intersection with said North South 1/4 Section line of Section 22; thence North to the North West corner of the Southwest 1/4 of the Southwest 1/4 of the 10 11 Southeast 1/4 of said Section 22; thence East along the North line of said Southwest 1/4 of the 12 Southwest 1/4 of the Southeast 1/4 of Section 22 to its point of intersection with the 211.4 feet 13 contour; thence in a general North Easterly direction along said contour to its point of 14 intersection with the West line of the Southeast 1/4 of the Northeast 1/4 of the Southeast 1/4 of 15 said Section 22; thence North to the Northwest corner of said Southeast 1/4 of the Northeast 1/4 16 of the Southeast 1/4 of Section 22; thence East along the North line of said Southeast 1/4 of the 17 Northeast 1/4 of the Southeast 1/4 to its point of intersection with the 211.4 feet contour; thence 18 in a general Easterly direction along said contour to its point of intersection with a line 500 feet 19 East of and parallel with the West Section line of Section 23, Township 3 South, Range 12 East, 20 M.D.B.& M; thence South along this last described line to its point of intersection with the South 21 line of the Northwest 1/4 of the Northwest 1/4 of the Southwest 1/4 of said Section 23; thence 22 East to the Southeast corner of said Northwest 1/4 of the Northwest 1/4 of the Southwest 1/4; 23 thence North along the East line of said Northwest 1/4 of the Northwest 1/4 of the Southwest 1/4 24 to a point distant 482.79 feet south of the Northeast corner of the Southwest 1/4 of the Southwest 25 1/4 of the Northwest 1/4 of said Section 23; thence Northwesterly to a point on the West line of 26 said Section 23, said point being distant 290.47 feet south of the Northwest corner of said 27 Southwest 1/4 of the Southwest 1/4 of the Northwest 1/4; thence South along the West line of 28 said Section 23 to its point of intersection with the 211.4 feet contour; thence in a general 29 Westerly and Northerly direction along said contour to its point of intersection with a line 1100

feet West of and parallel with the East line of Section 21, Township 3 South, Range 12 East,

M.D.B.& M.; thence North along this last described line, 1100 feet West of and parallel with the

30

- 1 East line of said Section 21 to its Northerly point of intersection with the 211.4 feet contour:
- 2 thence in a general Northeasterly direction along said 211.4 feet contour to its point of
- 3 intersection with the East West 1/4 section line of Section 15, Township 3 South, Range 12 East,
- 4 M.D.B.& M., approximately 1150 feet East of the interior 1/4 Section corner of said Section 15;
- 5 thence East along the said East West 1/4 section line to its Easterly intersection with the 211.4
- 6 feet contour; thence in a general Easterly, North and Westerly direction along said 211.4 feet
- 7 contour to its point of intersection with the North Section line of Section 16, Township 3 South,
- 8 Range 12 East, M.D.B.& M.; thence West along the North line of said Section 16 to the
- 9 Northwest corner of said Section; thence North along the East section line of Section 8,
- Township 3 South, Range 12 East M.D.B.& M., to its point of intersection with the 211.4 feet
- contour; thence in a general Westerly and Northerly direction along said 211.4 feet contour to its
- point of intersection with the East section line of said Section 8 approximately 2100 feet North of
- the Southeast corner of said Section; thence North along said East section line of said Section 8
- 14 to its Northerly point of intersection with the 211.4 feet contour; thence in a general Northerly
- and Westerly direction along said 211.4 feet contour to its point of intersection with a line that
- extends Southerly, at right angles to the North 1/4 1/4 section line of said Section 8, at a point
- that is 990 feet West of the Northeast corner of the Southeast 1/4 of the Northeast 1/4 of said
- 18 Section 8; thence North to the said point on the North 1/4 1/4 Section line of said Section 8, 990
- 19 feet West of the said Northeast corner of the Southeast 1/4 of the Northeast 1/4 of said Section 8;
- 20 thence West along the North 1/4 1/4 section line of said Section 8 to a point distant 1600 feet
- west of said Northeast corner of the Southeast 1/4 of the Northeast 1/4 of said Section 8; thence
- south, at right angles to the North 1/4 1/4 section line of said Section 8, approximately 256 feet
- 23 to a point of intersection with the Northeasterly projection of the Northwesterly line of the edge
- of the road at Dam No. 6; thence South 40°10'47" West, along the projection of and the
- Northwesterly line of said edge road, a distance of 647 feet to a point on a fence line of the
- 26 existing corral; thence
- 27 South 40°26'46" East, along the corral fence, a distance of 97 feet to an angle point in said corral
- fence; thence South 47°47'52" West, along said corral fence, a distance of 61 feet to an angle
- 29 point in said corral fence; thence southerly along the existing fence line and along the westerly
- 30 edge of a road the following 19 courses:
- 31 1) South 24°55'16" East 402 feet;


- 1 2) South 22°23'23" West 145.4 feet;
- 2 3) South 34°02'52" West 407.4 feet;
- 3 4) South 12°29'29" West 518.7 feet;
- 4 5) South 00°37'00" West 247.4 feet;
- 5 6) South 06°19'07" West 66 feet;
- 6 7) South 19°26'37" West 61.3 feet;
- 7 8) South 23°22'42" West 419.3 feet;
- 8 9) South 32°51'41" West 83.6 feet;
- 9 10) South 46°13'04" West 87.6 feet;
- 10 11) South 52°30'10" West 116.1 feet;
- 11 12) South 52°03'19" West 350.5 feet;
- 12 13) South 58°49'49" West 112.8 feet;
- 13 14) South 65°27'54" West 336.1 feet;
- 14 15) South 51°19'02" West 69.4 feet;
- 15 16) South 23°01'20" West 69.4 feet;
- 16 17) South 02°25'40" East 116.4 feet;
- 17 18) South 25°01'57" East 116.4 feet;
- 18 19) South 23°23'00" East 61.7 feet to a point on a point on the South section line of said
- 19 Section 8; thence East, along the South section line of said Section 8, to its point of intersection
- with the 211.4 feet contour; thence in a general Southerly direction along said 211.4 feet contour
- 21 to its point of intersection with the West line of the Southeast 1/4 of the Northwest 1/4 of Section
- 22 17, Township 3 South, Range 12 East, M.D.B.& M.; thence South along this last described line
- 23 to its Southerly point of intersection with the 211.4 feet contour; thence in a general
- 24 Southwesterly direction along said 211.4 feet contour to its point of intersection with the West
- section line of Said Section 17; thence South along said West section line of said. Section 17 to
- 26 its Southerly point of intersection with the 211.4 feet contour; thence in a general Southeasterly
- 27 direction along said 211.4 feet contour to its point of intersection with the East West line through
- 28 the center of the North 1/2 of the Northwest 1/4 of Section 20, Township 3 South, Range 12
- East, M.D.B.& M.; thence West along the said line East and West through the center of the
- North half of the Northwest 1/4 of said Section 20 to its point of intersection with the West

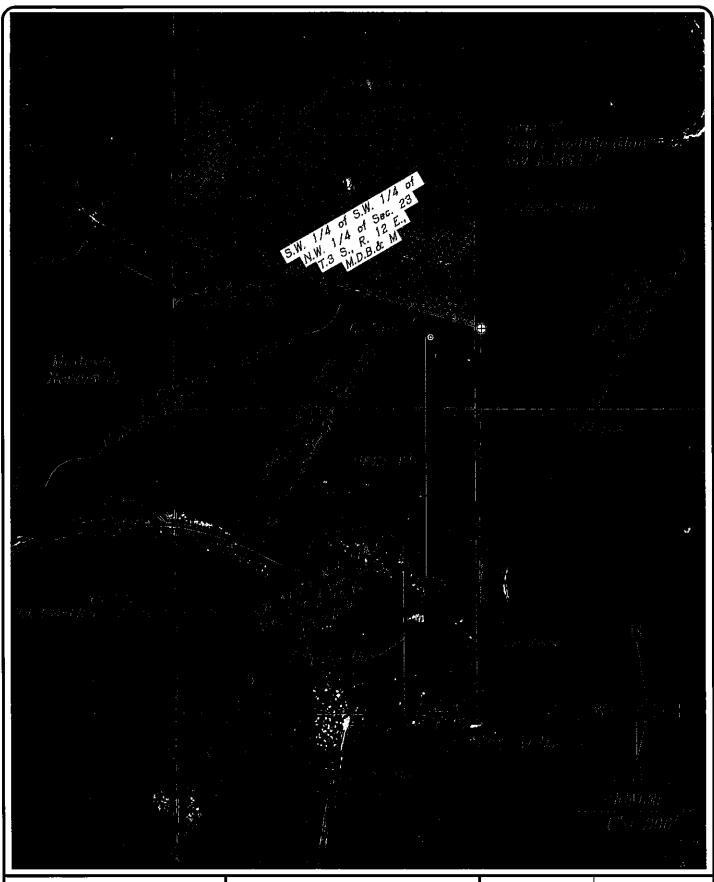
- section line of said. Section 20; thence South 00°17'26" East, along the West section line of
- 2 Section 20 of said Township and Range, a distance of 3454.9 feet to the Point of Beginning.

3

4 END DESCRIPTION

- 6 Revised January 26, 2015 to remove 5.84 acres situate in the SW ¼ of the SW ¼ of the NW ¼ of
- 7 Section 23, Township 3 South, Range 12 East, Mount Diablo Meridian.





Modesto Irrigation District

Exhibit -C

Date: June 19 2014 Dwg By: M. Jones
Scale: 1" = 200' App. By:

File Name: APN 08-04-10 Encroachment Exhibit