THE BOARD OF SUPERVISORS OF THE COUNTY OF STANISLAUS

ACTION AGENDA SUN	
DEPT: Public Works /////	BOARD AGENDA #_*C-5
Urgent ☐ Routine ☐	AGENDA DATE May 13, 2014
CEO Concurs with Recommendation YES NO (Information Attache	4/5 Vote Required YES NO
SUBJECT:	
Approval of a Purchase Agreement to Acquire Rig Easement (TCE) for the Crows Landing Road at West Arthur F. Silva and Tina M. Silva, Trustees, Assessor's F	Main Intersection Upgrade Project, Parcel Owner:
STAFF RECOMMENDATIONS:	
 Approve the purchase agreement for the acquisitied Parcel Number (APN) 058-006-002 (portion). 	ion of the ROW and TCE identified as Assessor's
2. Authorize the Chairman of the Board to execute the	he agreement.
,	
FISCAL IMPACT:	
The total estimated cost for the West Main Interse purchases of ROW. The \$47,475 for the purchase of the Fee-Regional Transportation Impact Fee program and with the purchase of this property, and \$1,800 for estimavailable in the Fiscal Year 2013-2014 Public Works Rose	his ROW is funded 100% from the Public Facilities consists of \$45,675 for compensation associated nated title insurance and escrow fees. Funding is
BOARD ACTION AS FOLLOWS:	No. 2014-236
On motion of Supervisor Withrow and approved by the following vote, Ayes: Supervisors: O'Brien, Chiesa, Withrow, Monteith, and Chanoes: Supervisors: None Excused or Absent: Supervisors: None Abstaining: Supervisor: None 1) X Approved as recommended 2) Denied 3) Approved as amended 4) Other: MOTION:	airman De Martini
Obristine Ferra	2 8

ATTEST:

CHRISTINE FERRARO TALLMAN, Clerk

File No.

Approval of a Purchase Agreement to Acquire Right-of-Way (ROW) and Temporary Construction Easement (TCE) for the Crows Landing Road at West Main Intersection Upgrade Project, Parcel Owner: Arthur F. Silva and Tina M. Silva, Trustees, Assessor's Parcel Number: 058-006-002 (Portion)

DISCUSSION:

The Crows Landing Road at West Main Intersection Upgrade project proposes to improve the intersection of Crows Landing Road and West Main Street. The proposed upgrades include:

- Construction of traffic signals:
- Widening the approaches and intersection to allow for dedicated left turn lanes:
- Improving pedestrian safety by:
 - Constructing Americans with Disabilities Act of 1990 accessible crosswalks and ramps; and
 - Widening the shoulders:
- Installing median dividers at the intersection; and,
- · Improving the storm drain runoff control by:
 - Installing a storm drainage system; and,
 - Upgrading the existing storm drain pump station.

The County needs to acquire ROW from Arthur F. Silva and Tina M. Silva, Trustees of The A & T 2005 Revocable Trust under instrument dated July 14, 2005, to accomplish this project. The property is located at 12636 West Main Street, Crows Landing, CA. The property owner has agreed to accept the following terms as outlined in the Agreement for Acquisition of Property in Attachment 1:

Property Owner: Arthur F. Silva and Tina M. Silva, Trustees

Amount of Compensation: \$45,675

Assessor's Parcel Number: 058-006-002 (portion)

Right-of-Way Acquisition Area (Exhibit 1): 0.7727 Acres (approximate) Right-of-Way Acquisition Area (Exhibit 2): 0.5546 Acres (approximate) Temporary Construction Easement (Exhibit 3): 0.1747 Acres (approximate)

The amount of compensation has been determined to be within the range of just compensation by an independent appraiser hired by the Consultant that is contracted with the County for all-inclusive engineering and project delivery services.

Overall, in order to construct the project, ROW acquisitions are required from eight parcels. Acquisitions are still being negotiated with the owners and/or tenants of three parcels.

POLICY ISSUES:

The recommended actions are consistent with the Board's priorities of providing A Safe Community, A Healthy Community, and A Well-Planned Infrastructure System by improving intersection safety and reducing greenhouse gas emissions by improving traffic flow in this area of Stanislaus County.

Approval of a Purchase Agreement to Acquire Right-of-Way (ROW) and Temporary Construction Easement (TCE) for the Crows Landing Road at West Main Intersection Upgrade Project, Parcel Owner: Arthur F. Silva and Tina M. Silva, Trustees, Assessor's Parcel Number: 058-006-002 (Portion)

STAFFING IMPACT:

There is no staffing impact associated with this item.

CONTACT PERSON:

Matt Machado, Public Works Director. Telephone: (209) 525-4130.

DB:sn

L:\ROADS\9729 - Crows Landing Rd at West Main Ave TS\Design\Board\Silva_058-006-002\9729_BOS 5-6-14_CLRWMIU.pdf

Agreement for Purchase Arthur F. & Tina M. Silva, Trustees Page 1 of 4

Project: Crows Landing Road at West Main

Street Intersection Upgrade Project

Grantor: The A & T 2005 Revocable Trust

under instrument dated July 14, 2005

APN: 058-006-002

AGREEMENT FOR ACQUISITION OF PROPERTY

This Agreement for Acquisition of Property is between the County of Stanislaus (County) and Arthur F. Silva & Tina M. Silva, Trustees of The A & T 2005 Revocable Trust under instrument dated July 14, 2005 (Grantor). This Agreement is expressly subject to approval by the County Board of Supervisors.

1. PROPERTY.

Grantor agrees to sell to County, and County agrees to purchase from Grantor, on the terms and conditions set forth in this Agreement, the real property interest described in the Exhibits, attached hereto which are incorporated herein by this reference (the "Property").

2. **DELIVERY OF DOCUMENTS/ESCROW.**

All documents necessary for the transfer of the Property shall be executed and delivered by Grantor to the County's designated Acquisition Agent.

This transaction shall be handled through an escrow with Chicago Title Company, 1700 Standiford Avenue, Suite 110, Modesto, CA 95350, at (209) 571-6300.

3. PURCHASE PRICE AND TITLE.

The consideration to be paid by the County for the Property is as follows:

Road Deed (Exhibit 1): 0.7727+/- Ac X \$17,500/Ac	\$13,525.00
Road Deed (Exhibit 2): 0.5546+/-Ac X \$17,500/Ac	\$ 9,705.00
Temporary Construction Easement (Exhibit 3):	
0.1747+/-Ac X \$17,500/Ac X 10% (1 yr)	\$ 305.00
Cost to Cure (200 sq. ft. lawn area, 4 palm trees, sign post, mailbox, etc)	\$ 6,250.00
Benefits	\$ 00.00
Administrative Settlement	\$15,890.00
Total	\$45,675.00

County shall deliver the Purchase Price no later than 45 days after Board of Supervisors approval and after delivery and execution of all necessary transfer documents. Grantor shall convey good, marketable and insurable title to the Property free and clear of all liens, encumbrances, taxes, assessments and leases recorded and/or unrecorded.

Good, marketable and insurable fee simple title to the Property shall be evidenced by a CLTA owner's policy of title insurance ("Title Policy"). The Title Policy shall be in the amount of the Purchase Price, showing title to the Property vested in County. It shall be a condition precedent to County's obligations under this Agreement that escrow holder is able to issue the Title Policy to County.

County shall pay all costs of any escrow, title insurance, and recording fees incurred in this transaction.

Grantor agrees that if claims are submitted by lien-holders, the County is hereby authorized to honor such claims and deduct the amount of said claims from the amount to be paid to the property owner. The County will notify the Grantor of any such claims prior to payment.

Grantor acknowledges that the acquisition of the Property by the County is for a public purpose, and therefore, the Property is otherwise subject to taking by the power of eminent domain. Grantor acknowledges that this transaction is a negotiated settlement in lieu of condemnation and agrees that the Purchase Price to be paid herein shall constitute full and fair compensation and consideration for any and all claims that Grantor may have against the County by reason of the acquisition, improvement, possession, use and/or occupancy of the Property, and Grantor waives any and all claims, including, but not limited to, claims for attorney fees, pre-condemnation damages, severance damages, business goodwill, relocation assistance, or any other claim.

If any eminent domain action that includes the Property, or any portion thereof, has been filed by the County, Grantor hereby agrees and consents to dismissal of said action. Grantor waives any and all claims to any money that may have been deposited with the State Treasurer in such action and further waives any and all claims for damages, costs, or litigation expenses, including attorney's fees, arising by virtue of the abandonment of the action pursuant to Section 1268.510 of the California Code of Civil Procedure.

4. PRORATION OF TAXES.

- (a) Taxes shall be prorated in accordance with California Revenue and Taxation Code section 5081 et seq., as of the recordation of the Grant Deed conveying title to County, except that where County has taken possession of the Property, taxes shall be prorated as of the date of possession.
- (b) Grantor authorizes County to deduct from the purchase price any amount necessary to satisfy any delinquent taxes, together with penalties and interest thereon, and any delinquent or non-delinquent assessments or bonds, which are to be cleared from the title to the Property.

Agreement for Purchase Arthur F. & Tina M. Silva, Trustees Page 3 of 4

5. **POSSESSION.**

Grantor agrees that immediately upon approval of this Agreeement by County, the County may enter upon and take possession of the Property. County agrees to leave that portion of said tract of land for the upon which entry is required in as neat and presentable condition as existed prior to such entry, with all fences, structures and other property belonging to the Grantor, which the County may find it necessary to remove or relocate in order to construct or reconstruct said Project to be replaced as nearly in their original condition and position as is reasonably possible.

6. HAZARDOUS WASTE MATERIAL.

The Grantor hereby represents and warrants that during the period of Grantor's ownership of the Property, there have been no disposals or releases of hazardous substances on, from, or under the Property. Grantor further represents and warrants that Grantor has no knowledge of any disposal or release of hazardous substances, on, from, or under the Property which may have occurred prior to Grantor taking title to the Property.

The Purchase Price of the Property reflects the fair market value of the Property without the presence of contamination. If the Property is found to be contaminated by the presence of hazardous substances which requires mitigation under Federal or State law, the County reserves the right to recover its clean-up costs from those who caused or contributed to the contamination, or who may be otherwise deemed responsible parties.

7. ENTIRE AGREEMENT.

This Agreement and the attached Exhibits constitute the entire agreement between the parties relating to the sale of the Property. Any prior agreements, promises, negotiations, or representations not expressly set forth in this Agreement are of no force and effect. Any amendment to this Agreement shall be of no force and effect unless it is in writing and signed by the County and Grantor.

(INTENTIONALLY LEFT BLANK)

Agreement for Purchase Arthur F. & Tina M. Silva, Trustees Page 4 of 4

IN WITNESS WHEREOF, the parties have executed this Agreement on $\sqrt{3,2014}$ as follows:

COUNTY OF STANISLAUS

Jim DeMartini

Chairman of the Board of Supervisors

GRANTOR:

The A & T 2005 Revocable Trust under instrument dated July 14, 2005

Arthur F. Silva, Trustee

Tina M. Silva, Trustee

ATTEST:

Christine Ferraro Tallman Clerk of the Board of Supervisors of the County of Stanislaus, State of California

Deputy Clerk

APPROVED AS TO CONTENT:

Department of Public Works

Mathew Machado, Director

APPROVED AS TO FORM:

John P. Doering

County Counsel

Thomas E. Boze

Deputy County Counsel



CHICAGO TITLE COMPANY 511226382-MW **NO FEE** RECORDING REQUESTED BY:

BOARD OF SUPERVISORS

RETURN TO: STANISLAUS COUNTY DEPARTMENT OF PUBLIC WORKS 1716 MORGAN ROAD MODESTO, CA 95358

Stanislaus, County Recorder Lee Lundrigan Co Recorder Office DOC- 2014-0031552-00

Acct 501-Chicago Title

Monday, MAY 19, 2014 08:00:00

Rcpt # 0003523477

KLR/R3/1-4

Road Name: Crows Landing Road at West Main Street

APN: 058-006-002

ROAD DEED

FOR A VALUABLE CONSIDERATION, receipt of which is hereby acknowledged,

Arthur F. Silva & Tina M. Silva, Trustees of The A & T 2005 Revocable Trust under instrument dated July 14, 2005.

do hereby grant to the COUNTY OF STANISLAUS, a political subdivision of the State of California, an easement for public road and utility purposes in the real property in the County of Stanislaus, State of California, described as:

SEE EXHIBIT "A" AND "B" APPROVED as to description: CERTIFICATE OF ACCEPTANCE AND CONSENT TO RECORDATION This is to certify that the interest in real property conveyed by the deed or grant dated_ From Arthur F. Silva & Tina M. Silva. Trustees of The A & T 2005 Revocable Trust under instrument dated July 14, 2005 to County of Stanislaus, a political subdivision of the State of California, is hereby accepted by the undersigned officer or agent on behalf of the Board of Supervisors of the County of Stanislaus, pursuant to authority conferred by resolution of the Board of Supervisors of the County of Stanislaus adopted on March 8, 2011 in accordance with the provisions of Government Code Section 27281, and the grantee consents to recordation thereof by its duly authorized officer. Mathew Machado, Director of Public Works of Stanislaus County, State of California

ACKNOWLEDGEMENT

STATE OF CALIFORNIA)	
COUNTY OF Stanislaus	
On 4/8/2014 before me, Maria Eleni Letes	, Notary
Public, personally appeared Arthur F. Silva and Tira M. Silva	
who proved to me on the basis of sevidence to be the person(s) whose name(s) is/are subscribed to the within instrument and acknow me that he/she/they executed the same in his/her/their authorized capacity(ies), and that by his signature(s) on the instrument the person(s), or the entity upon behalf of which the person(s) acted, the instrument. I certify under penalty of perjury under the laws of the State of California that the foregoing paragraphs	vledged to s/her/their executed
and correct.	
WITNESS my hand and official seal.	
Signature Maria Ellie Rello Novary Public (Seal) Maria Eleni Leics, Novary Public	



EXHIBIT "A"

ROAD DEDICATION

LEGAL DESCRIPTION

AREA 13

All that portion of the property granted to Arthur F. Silva and Tina M. Silva, Trustees of the A & T 2005 Revocable Trust, by Grant Deed recorded July 21, 2005 as Document No. 2005-0127558, Stanislaus County Records, situate in the North half of the northwest quarter of Section 21, Township 5 South, Range 9 East, Mount Diablo Meridian, Stanislaus County, California, more particularly described as follows:

COMMENCING at the section corner common to Sections 16, 17, 20 and 21, of said Township and Range;

thence along the West line of said northwest quarter of Section 21, South 00°12'01" West 1322.8 feet more or less to the southwest corner of said Silva property;

thence along said South line, South 89°18'12" East 37.00 feet to a point on the easterly right-of-way line of Crows Landing Road (variable width) and the TRUE POINT OF BEGINNING of this description:

thence along said easterly right-of-way line, North 00°01'38" East 1132.82 feet, more or less to a point on the South line of that certain property described in Grant Deed to Yasir Khanshali, filed for record on January 18, 1995 as Document No. 1995-0003161, Stanislaus County Records;

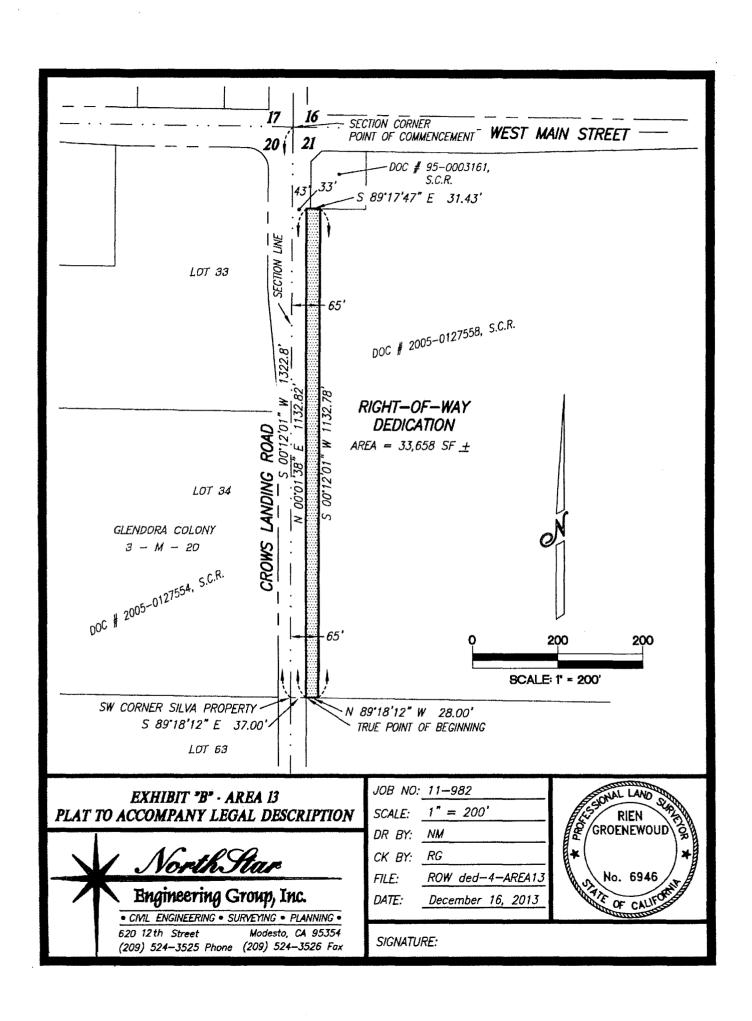
thence leaving said easterly right-of-way line and proceeding along said South line South 89°17'47" East 31.43 feet;

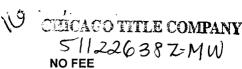
thence leaving said South line and proceeding parallel with and 65.00 feet distant at right angles from said West line of Section 21, South 00°12'01" West 1132.78 feet more or less to the South line of said Silva property;

thence along said South line, North 89°18'12" West 28.00 feet to the point of beginning.

Containing 33,658 square feet, more or less.

December 13, 2013





RECORDING REQUESTED BY: BOARD OF SUPERVISORS

RETURN TO: STANISLAUS COUNTY DEPARTMENT OF PUBLIC WORKS 1716 MORGAN ROAD MODESTO, CA 95358

Stanislaus, County Recorder Lee Lundrigan Co Recorder Office

DOC- 2014-0031553-00

Acct 501-Chicago Title

Monday, MAY 19, 2014 08:00:00

Rcpt # 0003523478

KLR/R3/1-4

Road Name: Crows Landing Road at West Main Street

APN: 058-006-002

ROAD DEED

FOR A VALUABLE CONSIDERATION, receipt of which is hereby acknowledged,

Arthur F. Silva & Tina M. Silva, Trustees of The A & T 2005 Revocable Trust under instrument dated July 14, 2005,

do hereby grant to the COUNTY OF STANISLAUS, a political subdivision of the State of California, an easement for public road and utility purposes in the real property in the County of Stanislaus, State of California, described as:

SEE EXHIBIT "A" AND "B"

By Arthur F. Silva, Trustee

Dated: 4-8-20/4

Dated: 4-8-20/4

Dated: 5 4 2014

CERTIFICATE OF ACCEPTANCE AND CONSENT TO RECORDATION

This is to certify that the interest in real property conveyed by the deed or grant dated April 6, 2014

From Arthur F. Silva & Tina M. Silva, Trustees of The A & T 2005 Revocable Trust under instrument dated July 14, 2005 to County of Stanislaus, a political subdivision of the State of California, is hereby accepted by the undersigned officer or agent on behalf of the Board of Supervisors of the County of Stanislaus adopted on March 8, 2011 in accordance with the provisions of Government Code Section 27281, and the grantee consents to recordation thereof by its duly authorized officer.

Mathew Machado, Director of Public Works of Stanislaus County, State of California

Dated:

11 mi

ACKNOWLEDGEMENT

STATE OF CALIFORNIA)	
COUNTY OF STAMICIOUS	
On 4/8/2014 before me, MAYIA Ellin Leles Public, personally appeared AYMWY F. SIVA And TIME	, Notary
Public, personally appeared <u>KYTVWY F. SWA UMA UMA</u>	M. SIVa
, where evidence to be the person(s) whose name(s) is/are subscribed to the me that he/she/they executed the same in his/her/their authorized signature(s) on the instrument the person(s), or the entity upon behavior instrument.	ed capacity(ies), and that by his/her/their
I certify under penalty of perjury under the laws of the State of Califand correct.	fornia that the foregoing paragraph is true
WITNESS my hand and official seal.	
Signature Maria Elevi Keles, Notary Public Maria Ellni Leles, Notary Rushic	(Seal)
	MARIA ELENI LELES Commission # 1961956 Notary Public - California Sacramento County My Comm. Expires Nov 26, 2015

EXHIBIT "A"

ROAD DEDICATION

LEGAL DESCRIPTION

AREA 3

All that portion of the property granted to Arthur F. Silva and Tina M. Silva, Trustees of the A & T 2005 Revocable Trust, by Grant Deed recorded July 21, 2005 as Document No. 2005-0127558, Stanislaus County Records, situate in the north half of the northwest quarter of Section 21, Township 5 South, Range 9 East, Mount Diablo Meridian, Stanislaus County, California, more particularly described as follows:

COMMENCING at the section corner common to Sections 16, 17, 20 and 21, of said Township and Range;

thence along the North line of said northwest quarter of Section 21, South 89°17'47" East 170.27 feet;

thence South 00°42'13" West 30.00 feet to the southerly line right-of-way line of West Main Street and the TRUE POINT OF BEGINNING of this description;

thence along the said southerly right-of-way of West Main Street,

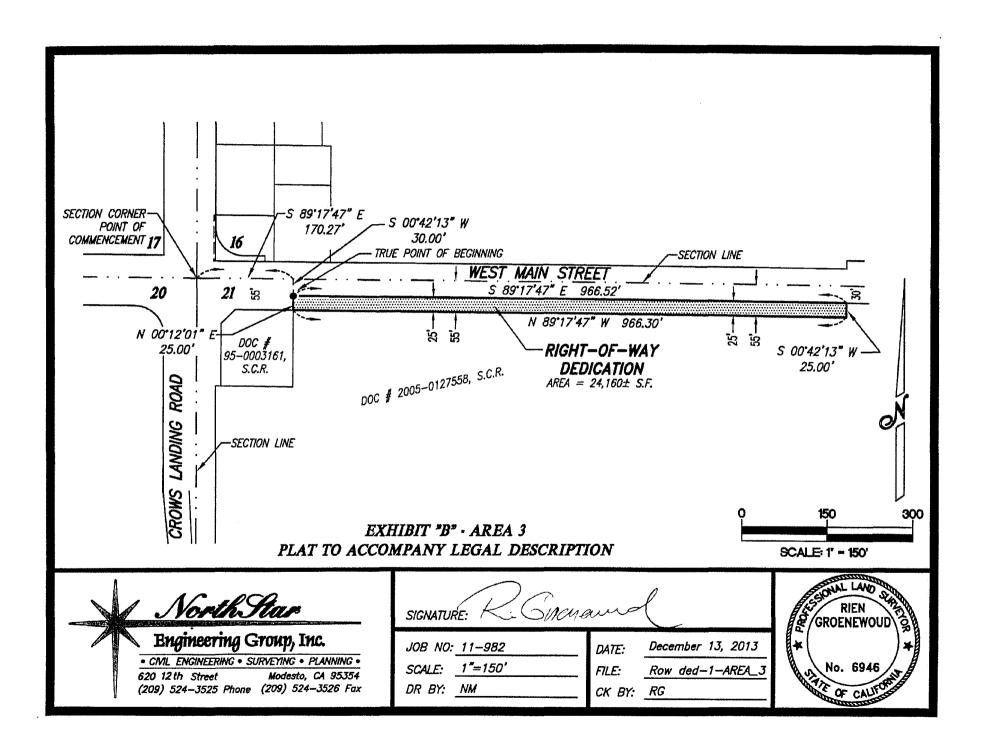
South 89°17'47" East 966.52 feet;

thence leaving said southerly right-of-way line and proceeding South 00°42'13" West 25.00 feet;

thence parallel with and 25.00 feet distant at right angles from said North line of Section 21, North 89°17'47" West 966.30 feet to the westerly line of said Silva property; thence along said westerly line, North 00°12'01" East 25.00 feet to the point of beginning.

Containing 24,160 square feet, more or less.

December 13, 2013



NO FEE RECORDING REQUESTED BY: BOARD OF SUPERVISORS

EXHIBIT "3"

RETURN TO: STANISLAUS COUNTY DEPARTMENT OF PUBLIC WORKS 1716 MORGAN ROAD MODESTO, CA 95358

Road Name: Crows Landing Road at West Main Street

APN: 058-006-002

TEMPORARY CONSTRUCTION EASEMENT

FOR A VALUABLE CONSIDERATION, receipt of which is hereby acknowledged,

Arthur F. Silva & Tina M. Silva, Trustees of The A & T 2005 Revocable Trust under instrument dated July 14, 2005,

do hereby grant to the COUNTY OF STANISLAUS, a political subdivision of the State of California, a **temporary construction easement** for access and construction purposes in the real property in the County of Stanislaus, State of California, described as:

By Arthur F. Silva, Trustee

Dated: H - S - D / H

Dated: H - S -

The Temporary Construction Easement shall commence on the date of this agreement and shall automatically terminate and expire upon the date of the improvements are completed and a Notice of Completion is filed for record with the Stanislaus County Recorder. All rights and benefits of the Grantee in, to and under the Temporary Construction Easement shall automatically terminate and shall cease to be enforceable or in effect.

Mathew Machado, Director of Public Works of Stanislaus County, State of California

grantee consents to recordation thereof by its duly authorized officer.

<u>ACKNOWLEDGEMENT</u>

STATE OF CALIFORNIA)	
COUNTY OF STANISMUS	
On 4 8 2014 before me, Willia Eleni Leles Public, personally appeared AYMUV F. SILVA and TIM	na M. Silva
·	, who proved to me on the basis of satisfactory o the within instrument and acknowledged to rized capacity(ies), and that by his/her/thei
I certify under penalty of perjury under the laws of the State of C and correct.	California that the foregoing paragraph is true
WITNESS my hand and official seal.	
Signature Maria Ellie Pello Nothing Public Maria Eleni Lies, Nothing Public	(Seal)
	MARIA ELENI LELES Commission # 1961956 Notary Public - California Sacramento County My Comm. Expires Nov 26, 2015

EXHIBIT "A"

TEMPORARY CONSTRUCTION EASEMENT

LEGAL DESCRIPTION

AREA 10

All that portion of the property granted to Arthur F. Silva and Tina M. Silva, Trustees of the A & T 2005 Revocable Trust, by Grant Deed recorded July 21, 2005 as Document No. 2005-0127558, Stanislaus County Records, situate in the north half of the northwest quarter of Section 21, Township 5 South, Range 9 East, Mount Diablo Meridian, Stanislaus County, California, more particularly described as follows:

COMMENCING at the section corner common to Sections 16, 17, 20 and 21, of said Township and Range;

thence along the North line of said northwest quarter of Section 21, South 89°17'47" East 1083.81 feet;

thence South 00°42'13" West 55.00 feet to the **TRUE POINT OF BEGINNING** of this description;

thence South 01°42'13" West 10.00 feet;

thence parallel with and 65.00 feet distant at right angles from said North line of Section 21 North 89°17'47" West 761.15 feet;

thence North 00°42'13" East 10.00 feet to a point which is 55.00 feet distant at right angles from said North line of Section 21;

thence along a line parallel with and 55.00 feet distant at right angles from said Section line, South 89°17'47" East 761.15 feet to the point of beginning.

Containing 7,611 square feet, more or less.

No. 6946

December 12, 2013

