### THE BOARD OF SUPERVISORS OF THE COUNTY OF STANISLAUS ACTION AGENDA SUMMARY

DEPT: Public Works MM	BOARD AGENDA # *C-1
Urgent Routine	AGENDA DATE June 18, 2013
CEO Concurs with Recommendation YES NO (Information Attached)	4/5 Vote Required YES NO
SUBJECT:	
Approval of Purchase Agreement to Acquire Road Right Parcel Owner: K. Darpinian & Sons, Inc., a Califor 074-015-010 (Portion), and 074-015-015 (Portion and Acc	nia Corporation; APN: 074-015-007 (Portion),
STAFF RECOMMENDATIONS:	
<ol> <li>Approve the purchase agreement for the acquisition of parcel number (APN): 074-015-007, 074-015-010, and</li> </ol>	
2. Authorize the Chairman of the Board to execute the agr	reement.
<ol> <li>Direct the Director of Public Works to sign and cause to County as authorized by Board Resolution No. 2011-14</li> </ol>	
FISCAL IMPACT:	·
The total estimated cost for this project is \$15,400,000. Way (ROW) is funded 100% from the Public Facilities Fe and consists of \$232,495 for the purchase of a portion of an access easement to be granted to the adjacent p insurance and escrow fees.	ee-Regional Transportation Impact Fee program real property on three parcels, compensation for
BOARD ACTION AS FOLLOWS:	
BOARD ACTION AS FOLLOWS.	<b>No.</b> 2013-304
On motion of Supervisor Monteith , Seco and approved by the following vote,  Ayes: Supervisors: O'Brien, Withrow, Monteith, De Martini and Chai Noes: Supervisors: None  Excused or Absent: Supervisors: None  Abstaining: Supervisor: None  1) X Approved as recommended	
2) Denied	
3) Approved as amended	
4) Other: MOTION:	

CHRISTINE FERRARO TALLMAN, Clerk

ATTEST:

File No.

Approval of Purchase Agreement to Acquire Road Right-of-Way for the Claribel Road Widening Project, Parcel Owner: K. Darpinian & Sons, Inc., a California Corporation; APN: 074-015-007 (Portion), 074-015-010 (Portion), and 074-015-015 (Portion and Access Easement)

#### **DISCUSSION:**

The Claribel Road Widening project proposes to widen Claribel Road from two lanes to four lanes, construct a Class I Bikeway, replace the Modesto Irrigation District Lateral No. 6 bridge with concrete pipe culverts, and signalize the intersection of Coffee Road at Claribel Road.

On May 22, 2012, the Board of Supervisors adopted the Initial Study and Mitigated Negative Declaration for the project.

County Public Works staff is currently in the process of acquiring the ROW necessary to complete the project. The County needs to acquire ROW from K. Darpinian & Sons, Inc., a California Corporation, to accomplish this project. An access easement will be granted to 'K-B Farm Fab and Welding' from 'K. Darpinian & Sons, Inc.' to replace truck access to the adjacent property, which will be eliminated by the project. The properties are located on the north side of Claribel Road between McHenry Road and Coffee Road. The property owners have agreed to accept the following as outlined in the Agreement for Acquisition of Property in Attachment 1:

- Property Owner(s): K. Darpinian & Sons, Inc., a California Corporation
- Amount of Compensation: \$232,495
- APN: 074-015-007 (portion) and 074-015-010 (portion), ROW area: 4.88 Acres
- APN: 074-015-015 (portion), ROW area: 1.03 Acres
- APN: 074-015-007; access easement area: 0.24 Acres

The amount of compensation has been determined to be within the range of just compensation by an independent appraiser hired by the county. In order to construct the project, ROW acquisition is required from 17 parcels. ROW acquisition is still being negotiated with the owners of the 12 remaining parcels.

#### **POLICY ISSUES:**

The recommended actions are consistent with the Board's priorities of providing a Safe Community, a Healthy Community, and a Well-Planned Infrastructure System by improving traffic safety and flow in this area of Stanislaus County.

#### STAFFING IMPACT:

There is no staffing impact associated with this item.

#### **CONTACT PERSON:**

Matt Machado, Public Works Director. Telephone: (209) 525-4130.

AV:sn

### "ATTACHMENT 1"

Agreement for Purchase K. Darpinian & Sons, Inc. Page 1 of 4

Project: Claribel Road Widening Grantor: K. Darpinian & Sons, Inc.,

a California corporation

APN: 074-015-007, 010 & 015 (portion)

### AGREEMENT FOR ACQUISITION OF PROPERTY

This Agreement for Acquisition of Property is between the County of Stanislaus (County) and K. Darpinian & Sons, Inc., a California corporation (Grantor). This Agreement is expressly subject to approval by the County Board of Supervisors.

#### 1. PROPERTY.

Grantor agrees to sell to County, and County agrees to purchase from Grantor, on the terms and conditions set forth in this Agreement, the fee simple portion of real property described in Exhibits A & A-1 and shown in Exhibits B & B-1, along with an easement on the real property described in Exhibit A-2 and shown in Exhibit B-2, each attached hereto which are incorporated collectively herein by this reference (the "Property"), and improvements.

#### 2. DELIVERY OF DOCUMENTS/ESCROW.

All documents necessary for the transfer of the Property shall be executed and delivered by Grantor to the County's designated Acquisition Agent. Close of escrow shall occur AFTER July 1, 2013, but no later than July 8, 2013.

This transaction shall be handled through an escrow with First American Title Company, 1506 H Street, Modesto, CA 95354, at (209) 529-5000.

#### 3. PURCHASE PRICE AND TITLE.

The consideration to be paid by the County for the Property and improvements (the "Purchase Price") is TWO HUNDRED THIRTY-TWO THOUSAND FOUR HUNDRED NINETY-FIVE AND NO/100 DOLLARS (\$232,495.00), and is payable and segregated as follows:

\$ <u>170,800.00</u>	Fee Simple for APN 074-015-007 & 010: 4.88+/- Acres
\$ <u>6,227.00</u>	Easement for APN 074-015-007: 0.2372+/- Acres (or 10,330+/- Sq. Ft.)
\$ <u>12,500.00</u>	Cost to Cure (074-015-007 & 010): removal of 190 trees, agricultural lane
\$ <u>36,218.00</u>	Fee Simple for APN 074-015-015: 45,077+/- Sq. Ft.
\$ <u>6,750.00</u>	Cost to Cure (APN 074-015-015): removal of 95 trees, agricultural lane
\$232,495.00	Total

Agreement for Purchase K. Darpinian & Sons, Inc. Page 2 of 4

County shall deliver the Purchase Price no later than 45 days after Board of Supervisors approval and after delivery and execution of all necessary transfer documents. Grantor shall convey good, marketable and insurable title to the Property free and clear of all liens, encumbrances, taxes, assessments and leases recorded and/or unrecorded.

Good, marketable and insurable fee simple title to the Property shall be evidenced by a CLTA owner's policy of title insurance ("Title Policy"). The Title Policy shall be in the amount of \$213,245.00, showing title to the Property vested in County. It shall be a condition precedent to County's obligations under this Agreement that escrow holder is able to issue the Title Policy to County.

County shall pay all costs of any escrow, title insurance, and recording fees incurred in this transaction.

The Grantor agrees that if claims are submitted by lien-holders, the County is hereby authorized to honor such claims and deduct the amount of said claims from the amount to be paid to the property owner. The County will notify the Grantor of any such claims prior to payment.

The Grantor acknowledges that this transaction is a negotiated settlement in lieu of condemnation and agrees that the Purchase Price to be paid herein is in full settlement of any claims for compensation or damages that may have arisen, including, but not limited to, attorney fees, pre-condemnation damages, severance damages, business goodwill, or any other claim regarding the acquisition of the Property or construction of improvements thereon.

#### 4. PRORATION OF TAXES.

- (a) Taxes shall be prorated in accordance with California Revenue and Taxation Code section 5081 et seq., as of the recordation of the Grant Deed conveying title to County, except that where County has taken possession of the Property, taxes shall be prorated as of the date of possession.
- (b) Grantor authorizes County to deduct from the purchase price any amount necessary to satisfy any delinquent taxes, together with penalties and interest thereon, and any delinquent or non-delinquent assessments or bonds, which are to be cleared from the title to the Property.

#### 5. LEASE WARRANTY

Grantor represents and warrants to County that there are no oral or written leases on all or any portion of property exceeding a period of one month, and Grantor further agrees to hold County harmless and reimburse County for any an all of its losses and expenses Agreement for Purchase K. Darpinian & Sons, Inc. Page 3 of 4

occasioned by reason of any lease of said property held by any tenant of Grantor for a period exceeding one month, except: NONE.

#### 6. POSSESSION.

Grantor agrees that immediately upon approval of this Agreeement by County, the County may enter upon and take possession of the Property.

#### 7. HAZARDOUS WASTE MATERIAL

The Grantor hereby represents and warrants that during the period of Grantor's ownership of the Property, there have been no disposals or releases of hazardous substances on, from, or under the Property. Grantor further represents and warrants that Grantor has no knowledge of any disposal or release of hazardous substances, on, from, or under the Property which may have occurred prior to Grantor taking title to the Property.

The Purchase Price of the Property reflects the fair market value of the Property without the presence of contamination. If the Property is found to be contaminated by the presence of hazardous substances which requires mitigation under Federal or County law, the County reserves the right to recover its clean-up costs from those who caused or contributed to the contamination.

IN WITNESS WHEREOF, the parties have executed this Agreement on <u>June 18, 2013</u> as follows:

**COUNTY OF STANISLAUS** 

Vito Chiesa

Chairman of the Board of Supervisors

ATTEST:

Christine Ferraro Tallman
Clerk of the Board of Supervisors of the

County of Stanislaus, State of California

Dy: T

**GRANTOR** 

K. DARPINIAN & SONS, INC.,

a California corporation

By:\_\_\_

\_ ...\_.

ts: PRESIDENT

Name:

Its: SECRETI

Agreement for Purchase K. Darpinian & Sons, Inc. Page 4 of 4

APPROVED AS TO CONTENT: Department of Public Works

By:\_

Matt Machado

**Public Works Director** 

APPROVED AS TO FORM:

John P. Doering, County Counsel

By:

Thomas E. Boze

Deputy County Counsel

NO FEE RECORDING REQUESTED BY: **BOARD OF SUPERVISORS** 

RETURN TO: STANISLAUS COUNTY **DEPARTMENT OF PUBLIC WORKS** 1716 MORGAN ROAD MODESTO, CA 95358

WE HEREBY CERTIFY THIS TO BE A TRUE AND CORRECT COPY OF THE ORIGINAL. RECORDED ON 7-3-13 INSTRUMENT NO. 2013-0057247 Road Name: CLARIBEL ROAD & COFFEE ROAD

APN: 074-015-007 & 074-015-010

### **GRANT DEED**

FOR A VALUABLE CONSIDERATION, receipt of which is hereby acknowledged,

K. Darpinian & Sons, Inc., a California Corporation

does hereby grant to the COUNTY OF STANISLAUS, a political subdivision of the State of California all that real property in the County of Stanislaus, State of California described as:

SEE EXHIBIT "A" AND "B"

(sign) Ly DARPINIAN, PRESIDENT	NELSON HALL, SECRET.	
Dated: (0/20/13	6/20 [13	
APPROVED as to description: L.S.F.	Dated: 7/1/2013	
This is to certify that the interest in real property conveyed From K. Darpinian & Sons. Inc., a California Corporation to County hereby accepted by the undersigned officer or agent on behalf of the authority conferred by resolution of the Board of Supervisors of the County the provisions of Government Code Section 27281, and the grante	d by the deed or grant dated y of Stanislaus a political subdivision of the State of Cali he Board of Supervisors of the County of Stanislaus, pu County of Stanislaus adopted on March 8, 2011 in accorda	rsuant to ance with
Matt Machado, Director of Public Works of Stanislaus County, State of California		
By Mattorn )	Dated: 7/1/13	

Dated: 7/1/13

County of STANISLANS  On 6/20/3 before me, personally appeared BARY D	Jam Jarpin	Here Insert Name and Title of the Officer    AND   ALLSON     Name(s) of Signer(s)	1 Public
JAMES T. BAKER  Commission # 1970600  Notary Public - Callernia  Stantslaus County  My Comm. Expires Feb 25, 2016	w en su to hii po po la po w	ho proved to me on the basis vidence to be the person(s) whose abscribed to the within instrument and me that he/she/they executed s/her/their authorized capacity(les) s/her/their signature(s) on the ispreson(s), or the entity upon behalerson(s) acted, executed the instrument certify under PENALTY OF PERJUWS of the State of California that aragraph is true and correct.	name(s) is/are acknowledged the same in and that by instrument the for which the nent.  URY under the the foregoing
	OPTION red by law, it	MAL may prove valuable to persons relying on the eattachment of this form to another documen	he document
and could prevent fraudulent re-	moval and r	eattachment of this form to another documen	nt.
Title or Type of Document:	DEE	<b>-</b> D	
Document Date:		Number of Pages:	
Signer(s) Other Than Named Above:	- Novikobilistini		
Capacity(les) Claimed by Signer(s)			
Signer's Name:			
☐ Corporate Officer — Title(s):		•	
□ Individual □ Partner □ Limited □ General Too of		☐ Individual ☐ Partner — ☐ Limited ☐ General	Top of the set have
☐ Attorney in Fact	thumb here	☐ Attorney in Fact	Top of thumb here
☐ Trustee		☐ Trustee	
☐ Guardian or Conservator		☐ Guardian or Conservator	
□ Other:		☐ Other:	
Signer Is Representing:		Signer Is Representing:	

## EXHIBIT "A" LEGAL DESCRIPTION CLARIBEL ROAD & COFFEE ROAD RIGHT OF WAY WIDENING A.P.N. 074-015-007 & 010

All that certain piece or parcel of land situate in the County of Stanislaus, State of California, lying within the Southeast quarter of Section 33, Township 2 South, Range 9 East, Mount Diablo Meridian, described as follows:

ALL that portion of that certain parcel of land conveyed to K. Darpinian & Sons, Inc., a California Corporation by Grant Deed filed in the Office of the Recorder of the County of Stanislaus on May, 6, 1958 in Volume 1481 at Page 689 of Official Records of Stanislaus County, being more particularly described as follows:

COMMENCING at the Southeast corner of said Section 33; thence North 44°57'09" West, a distance of 28.53 feet to the point of intersection of the North right of way line of a 40.00 foot wide County Road known as Claribel Road and West right of way line of a 40.00 foot wide County Road known as Coffee Road and being the TRUE POINT OF BEGINNING of this description; thence North 89°27'42" West along said North right of way line of Claribel Road, a distance of 2478.25 feet to a point on the Southerly Extension of the East line of Parcel B as shown on that map filed in the Office of the Recorder on May 23, 1967 in Book 3 of Parcel Maps at Page 78; thence North 00°25'59" West along last said Southerly extension and the East line of Parcel B, a distance of 70.01 feet to an angle point which lies 90.00 feet perpendicular to and North of the South line of the Southeast quarter of said Section 33; thence South 89°27'42" East, 90.00 feet North of and parallel with last said South line of the Southeast quarter, a distance of 1153.29 feet to an angle point; thence North 87°30'48" East, a distance of 454.75 feet to a point which lies 114.00 feet perpendicular to and North of the South line of the Southeast quarter of said Section 33; thence South 89°27'42" East, 114.00 feet North of and parallel with last said South line of the Southeast quarter, a distance of 704.36 feet to an angle point; thence North 83°35'47" East, a distance of 92.14 feet to an angle point; thence North 63°35'20" East, a distance of 43.82 feet to a point which lies 55.00 feet perpendicular to and West of the East line of the Southeast quarter of said Section 33; thence North 00°26'35" West, 55.00 feet West of and parallel with last said East line of the Southeast quarter, a distance of 134.84 feet to an angle point; thence North 06°20'03" East, a distance of 196.11 feet; thence North 01°10′03" East, a distance of 117.13 feet; thence North 89°33′25" East, a distance of 8.56 feet to a point on the West right of way line of said Coffee Road; thence South 00°26'35" East along last said line, a distance of 572.27 feet to the point of beginning of this description.

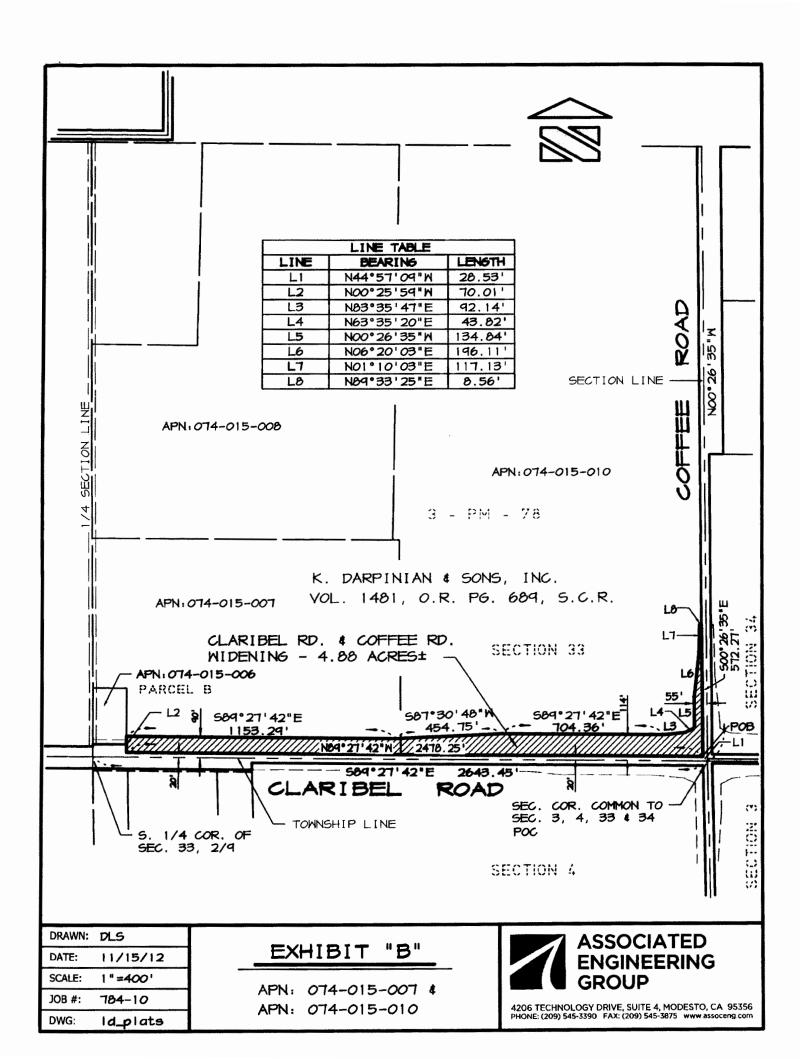
CONTAINING 4.88 Acres more or less.

SUBJECT to all easements and/or rights of way of record.

Dave Skidmore, P.L.S. 7126

of the signal of the state of t

D.L. SKIDMORE



AND CORRECT COPY OF THE ORIGINAL. NO FEE RECORDED ON 7-3-1 **RECORDING REQUESTED BY: BOARD OF SUPERVISORS** INSTRUMENT NO. 2013 **RETURN TO:** STANISLAUS COUNTY **DEPARTMENT OF PUBLIC WORKS** 1716 MORGAN ROAD **MODESTO, CA 95358** Road Name: CLARIBEL ROAD APN: 074-015-015 GRANT DEED FOR A VALUABLE CONSIDERATION, receipt of which is hereby acknowledged, K. Darpinian & Sons, Inc., a California Corporation does hereby grant to the COUNTY OF STANISLAUS, a political subdivision of the State of California all that real property in the County of Stanislaus, State of California described as: SEE EXHIBIT "A" AND "B" Dated: し・ら.ド・ APPROVED as to description: Dated: CERTIFICATE OF ACCEPTANCE AND CONSENT TO RECORDATION This is to certify that the interest in real property conveyed by the deed or grant dated\_ From K. Darpinian & Sons, Inc., a California Corporation to County of Stanislaus a political subdivision of the State of California, is hereby accepted by the undersigned officer or agent on behalf of the Board of Supervisors of the County of Stanislaus, pursuant to authority conferred by resolution of the Board of Supervisors of the County of Stanislaus adopted on March 8, 2011 in accordance with the provisions of Government Code Section 27281, and the grantee consents to recordation thereof by its duly authorized officer. Matt Machado, Director of Public Works of Stanislaus County, State of California

WE HEREBY CERTIFY THIS TO BE A TRUE

On 6/20/13 before me, opersonally appeared 642/ DA	JAMES T. BAKER, NOTARY PUBLIC Here insert Name and Tile of the Officer ARPINIAN AND NELSON HALL
JAMES T. BAKER Gommission & 1970000 Notery Public - California Stanislaus Gounty My Comm. Expires Feb 25, 2016  Place Notery Seal Above  Though the information below is not required and could prevent fraudulent remo	who proved to me on the basis of satisfactory evidence to be the person(s) whose name(s) is are subscribed to the within instrument and acknowledged to me that he/she/they executed the same in his/her/their authorized capacity(ies), and that by his/her/their signature(s) on the instrument the person(s), or the entity upon behalf of which the person(s) acted, executed the instrument.  I certify under PENALTY OF PERJURY under the laws of the State of California that the foregoing paragraph is true and correct.  WITNESS my hand and official seal.  Signature:  Signature:  Signature of Notary Public on the document noval and realtashment of this form to another document.
Title or Type of Document:	De60.
	Number of Pages:
Signer(s) Other Than Named Above:	
Capacity(les) Claimed by Signer(s)	
Signer's Name:	Signer's Name:
□ Corporate Officer Title(s):	Corporate Officer Title(s):
	☐ Individual
☐ Individual	umb here Partner — Limited General Top of thumb here
□ Individual □ Partner — □ Limited □ General Top of thu	
☐ Individual ☐ Partner — ☐ Limited ☐ General ☐ Attorney in Fact ☐ Top of thu	☐ Attorney in Fact
□ Individual □ Partner □ Limited □ General □ Attorney in Fact □ Trustee	☐ Attorney in Fact ☐ Trustee
□ Individual □ Partner □ Limited □ General □ Attorney in Fact □ Trustee □ Guardian or Conservator	☐ Attorney in Fact ☐ Trustee ☐ Guardian or Conservator
Signer's Name:  Corporate Officer — Title(s): Individual Partner — Limited General Attorney in Fact Guardian or Conservator Other: Signer Is Representing: National Notary Association • National Notary.org • 1-800-US NOTA	☐ Attorney in Fact ☐ Trustee ☐ Guardian or Conservator ☐ Other:

# EXHIBIT "A" LEGAL DESCRIPTION CLARIBEL ROAD RIGHT OF WAY WIDENING A.P.N. 074-015-015

All that certain piece or parcel of land situate in the County of Stanislaus, State of California, lying within the Southwest quarter of Section 33, Township 2 South, Range 9 East, Mount Diablo Meridian, described as follows:

ALL that portion of that certain parcel of land conveyed to K. Darpinian & Sons, Inc. by Grant Deed filed in the Office of the Recorder of the County of Stanislaus on June 16, 1975 in Book 2710 of Official Records at Page 460 as Document No. 48737, being more particularly described as follows:

COMMENCING at the South quarter corner of said Section 33; thence North 00°25'59" West along the East line of said Southwest quarter of Section 33, a distance of 45.01 feet to a point on the North Right of way line of a County Road known as Claribel Road and being the TRUE POINT OF BEGINNING this description: thence North 89°28'00" West along last said line, said line being 45.00 feet North of and parallel with the South line of the Southeast quarter of the Southwest quarter of said Section 33, a distance of 647.24 feet to a point of intersection with that certain parcel of land conveyed to the State of California by Easement Deed filed in the Office of the Recorder of the County of Stanislaus on December 1, 2010 as Document Number 2010-0106564 of Official Records; thence North 86°01'22" West along the North line of said parcel of land conveyed to the State of California, a distance of 469.44 feet to a point on the East line of that certain parcel of land conveyed to the State of California by Grant Deed filed in the Office of the Recorder of the County of Stanislaus on November 4, 2009 as Document Number 2009-0106791 of Official Records; thence North 00°26'30" West along last said East line, a distance of 24.74 feet; thence South 88°15'10" East, a distance of 374.67 feet to a point which lies 90.00 feet North of , measured perpendicular to, said South line of the Southeast quarter of the Southwest quarter of said Section 33; thence South 89°28'00" East, 90.00 feet North of and parallel with last said line, a distance of 740.90 feet to a point on the East line of the Southwest quarter of said Section 33; thence South 00°25'59" East along last said line, a distance of 45.01 feet to the point of beginning of this description.

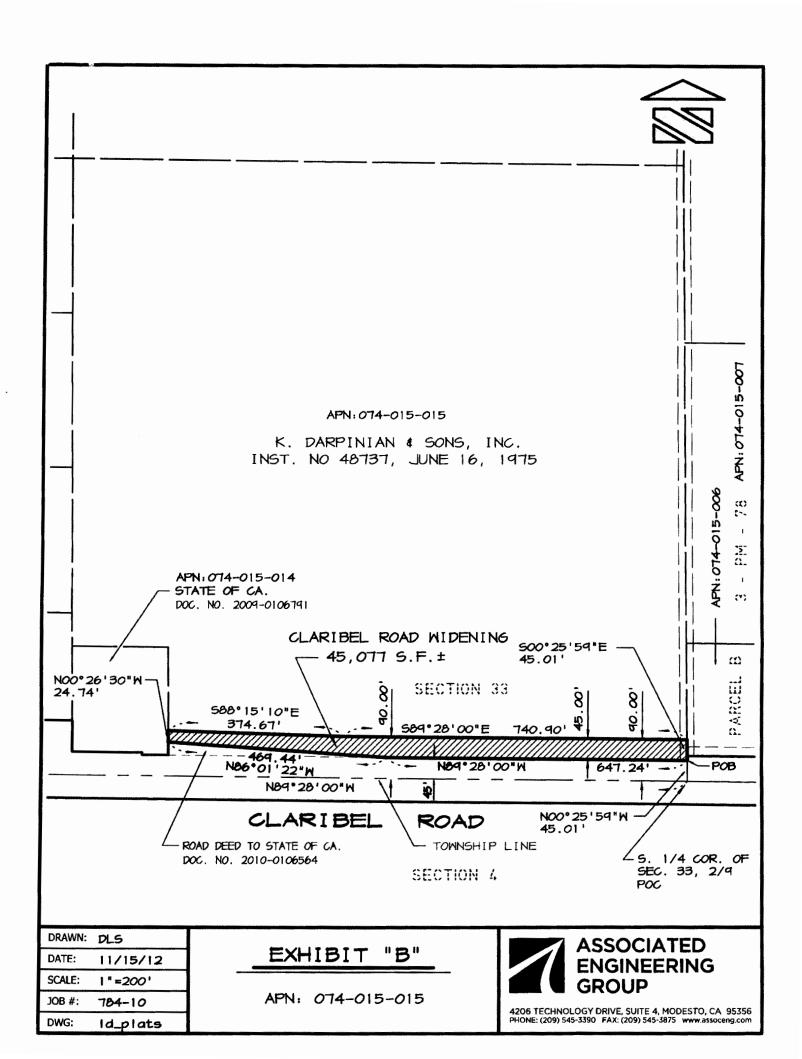
CONTAINING 45,077 Square Feet more or less.

SUBJECT to all easements and/or rights of way of record.

Dave Skidmore, P.LS. 7126

LAND ST

D.L. SKIDMORE



# EXHIBIT "A" LEGAL DESCRIPTION PRIVATE INGRESS – EGRESS EASEMENT A.P.N. 074-015-007

All that certain piece or parcel of land situate in the County of Stanislaus, State of California, lying within the Southeast quarter of Section 33, Township 2 South, Range 9 East, Mount Diablo Meridian, described as follows:

ALL that portion of that certain parcel of land conveyed to K. Darpinian & Sons, Inc., a California Corporation by Grant Deed filed in the Office of the Recorder of the County of Stanislaus on May, 6, 1958 In Volume 1481 at Page 689 of Official Records of Stanislaus County, being more particularly described as follows:

COMMENCING at the Southeast corner of Parcel B as shown on that map filed for record in the Office of the Recorder of the County of Stanislaus on May 23, 1967 in Book 3 of Parcel Maps at Page 78, said corner lies Northerly and Easterly the following (2) two courses: 1) North 00°25′59″ West, a distance of 45.01 feet and 2) South 89°27′42″ East, a distance of 145.20 feet from the South quarter corner of said Section 33; thence North 00°25′59″ West along the East line of said Parcel B, a distance of 45.01 feet to the TRUE POINT OF BEGINNING of this easement description; thence continuing North 00°25′59″ West along the East line of said Parcel B, a distance of 126.00 feet; thence South 89°27′42″ East, a distance of 82.00 feet; thence South 00°25′59″ East, a distance of 126.00 feet to a point which lies 90.00 feet North of, measured perpendicular to, the South line of said Section 33; thence North 89°27′42″ West, 90.00 feet northerly of and parallel with said South line of Section 33, a distance of 82.00 feet to the point of beginning of this easement description.

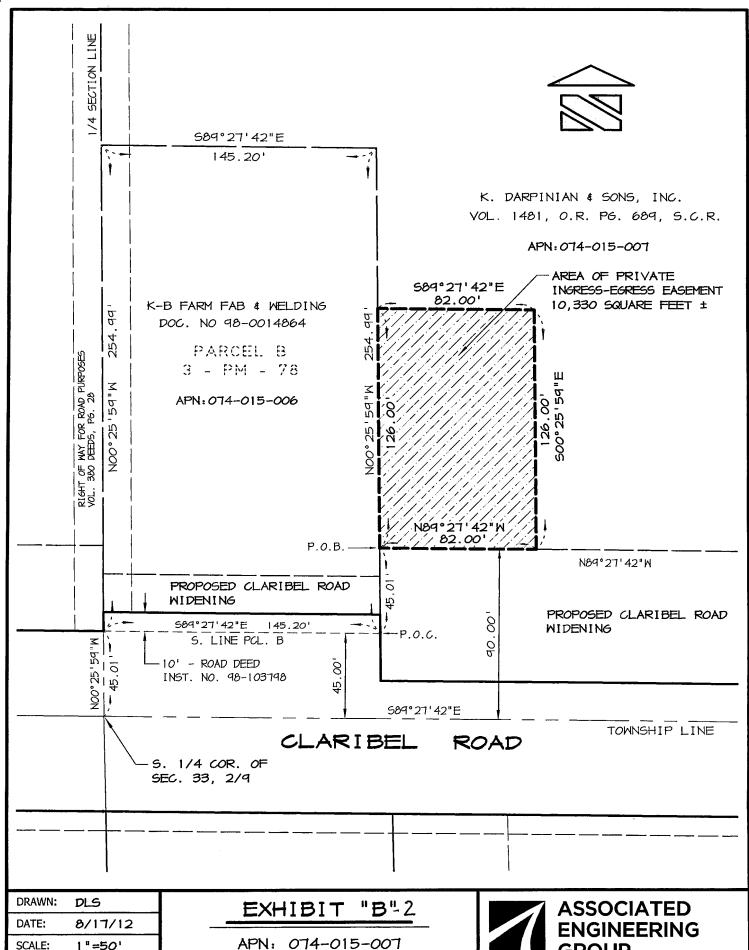
CONTAINING 10,330 Square Feet more or less.

SUBJECT to all easements and/or rights of way of record.

D.L. SKIDMORE

Dave Skidmore, P.L.S. 7126

8/17/12



SCALE: 1"=50' JOB #: 784-10 DWG: darp\_eas

PRIVATE INGRESS-EGRESS EASEMENT CALIFORNIA STANISLAUS COUNTY,



4206 TECHNOLOGY DRIVE, SUITE 4, MODESTO, CA 95356 PHONE: (209) 545-3390 FAX: (209) 545-3875 www.assoceng.com RECORDING REQUESTED BY: K. Darpinian and Sons, Inc.

5619 Coffee Road Modesto, California 95356

**RETURN TO:** 

K-B Farm Fab and Welding 707 Claribel Road Modesto, California 95356

APN: 074-015-007

WE HEREBY CERTIFY THIS TO BE A TRUE AND CORRECT COPY OF THE ORIGINAL.

RECORDED ON 7-3-1

INSTRUMENT NO.

-No Documentary Transfer Tax Due-

Space Above This Line for Recorder's Use

### **GRANT OF EASEMENT**

FOR A VALUABLE CONSIDERATION, receipt of which is hereby acknowledged, K. Darpinian and Sons, Inc., a California corporation

hereby grants to K-B Farm Fab and Welding, a General Partnership

A non-exclusive easement for ingress-egress purposes, consisting of all that real property in the County of Stanislaus, State of California described as follows:

See attached EXHIBIT "A" for complete legal description and as shown on EXHIBIT "B".

The rights granted by this instrument are subject to the following:

- a) Grantor reserves every incident of ownership not inconsistent with the easement and enjoyment of the same. Said reservation includes rights of ingress-egress for the benefit of the grantor.
- b) Conveyance of said ingress-egress easement does not include the right to use the easement for any other purpose.
- c) Grantee shall use said easement in such a way as to impose as slight a burden as possible on grantor's property.
- d) Said easement is appurtenant and interest shall run with the land.
- e) Maintenance of the property encumbered by said ingress-egress easement shall be the mutual responsibility of the dominant and servient property owners.

K. DARPINIAN & SONS, INC., a California corporation

Name

KESINENT

# EXHIBIT "A" LEGAL DESCRIPTION PRIVATE INGRESS – EGRESS EASEMENT A.P.N. 074-015-007

All that certain piece or parcel of land situate in the County of Stanislaus, State of California, lying within the Southeast quarter of Section 33, Township 2 South, Range 9 East, Mount Diablo Meridian, described as follows:

ALL that portion of that certain parcel of land conveyed to K. Darpinian & Sons, Inc., a California Corporation by Grant Deed filed in the Office of the Recorder of the County of Stanislaus on May, 6, 1958 in Volume 1481 at Page 689 of Official Records of Stanislaus County, being more particularly described as follows:

COMMENCING at the Southeast corner of Parcel B as shown on that map filed for record in the Office of the Recorder of the County of Stanislaus on May 23, 1967 in Book 3 of Parcel Maps at Page 78, said corner lies Northerly and Easterly the following (2) two courses: 1) North 00°25′59″ West, a distance of 45.01 feet and 2) South 89°27′42″ East, a distance of 145.20 feet from the South quarter corner of said Section 33; thence North 00°25′59″ West along the East line of said Parcel B, a distance of 45.01 feet to the TRUE POINT OF BEGINNING of this easement description; thence continuing North 00°25′59″ West along the East line of said Parcel B, a distance of 126.00 feet; thence South 89°27′42″ East, a distance of 82.00 feet; thence South 00°25′59″ East, a distance of 126.00 feet to a point which lies 90.00 feet North of, measured perpendicular to, the South line of said Section 33; thence North 89°27′42″ West, 90.00 feet northerly of and parallel with said South line of Section 33, a distance of 82.00 feet to the point of beginning of this easement description.

CONTAINING 10,330 Square Feet more or less.

SUBJECT to all easements and/or rights of way of record.

No. 7126

Dave Skidmore, P.L.S. 7126

8/17/12