THE BUARD OF SUPERVISORS OF THE CO	
DEPT: Public Works	BOARD AGENDA # *C-2
Urgent Routine	AGENDA DATE March 3, 2009
CEO Concurs with Recommendation YES NO (Information Attached)	4/5 Vote Required YES 🔲 NO 🔳
SUBJECT:	
Approval to Accept the Offer of Dedication for a Public Ut Colony Map Located West of Turlock	lity Easement as Delineated on the Palmbrook
STAFF RECOMMENDATIONS:	
<ol> <li>Accept the offer of dedication of Road "C" (Harding R Palmbrook Colony Map located west of Turlock.</li> </ol>	oad) through Lots 33-37, as offered on the
<ol><li>Authorize the Director of Public Works to record a Ce Recorder's Office for the Public Utility Easement (PUI)</li></ol>	•
FISCAL IMPACT:	
There is no fiscal impact associated with the item. Acc possible the construction by the City of Turlock of infrast San Joaquin River. Per the existing Maintenance Agreer costs associated with the installation, maintenance, repapermitted by the County. Maintenance of the Public Util Maintenance Agreement, will be the responsibility of the Operations budget.	ructure to carry tertiary treated wastewater to the ment, the City of Turlock will be responsible for al hir, replacement and use of the encroachment as ity Easement, outside of the conditions set in the
BOARD ACTION AS FOLLOWS:	No. 2009-138
On motion of Supervisor <u>Chiesa</u> , Sec and approved by the following vote, Aves: Supervisors: O'Brien, Chiesa, Grover, Monteith, and	conded by Supervisor <u>Grover</u> I Chairman DeMartini

CHRISTINE FERRARO TALLMAN, Clerk

ATTEST:

Approval to Accept the Offer of Dedication for a Public Utility Easement as Delineated on the Palmbrook Colony Map Located West of Turlock

## DISCUSSION:

Stanislaus County is working in conjunction with the City of Turlock (City) on improving their infrastructure. The City is planning the construction of a 30,000 foot, long 36-inch diameter pipeline to carry tertiary treated wastewater to the San Joaquin River. The goal is to remove this discharge from the Harding Drain as one step towards the long-term goal of removing discharge from the surface water of the State. This is primarily due to the anticipation of more stringent water quality requirements in the future.

The proposed route for this pipeline will be along the Harding Road right-of-way located west of Turlock. A portion of this road was dedicated on the Palmbrook Colony Subdivision Map, recorded in Book 5 of Maps, Page 7, Stanislaus County Records. (Exhibits 1&2). However the dedication at the time of recording was not accepted by Stanislaus County. The County is now exercising its' right as granted to them by the State Government Code known as Subdivision Map Act, Section 66477.2(b) to accept the right-of-way as a Public Utility Easement to facilitate the construction of this pipeline.

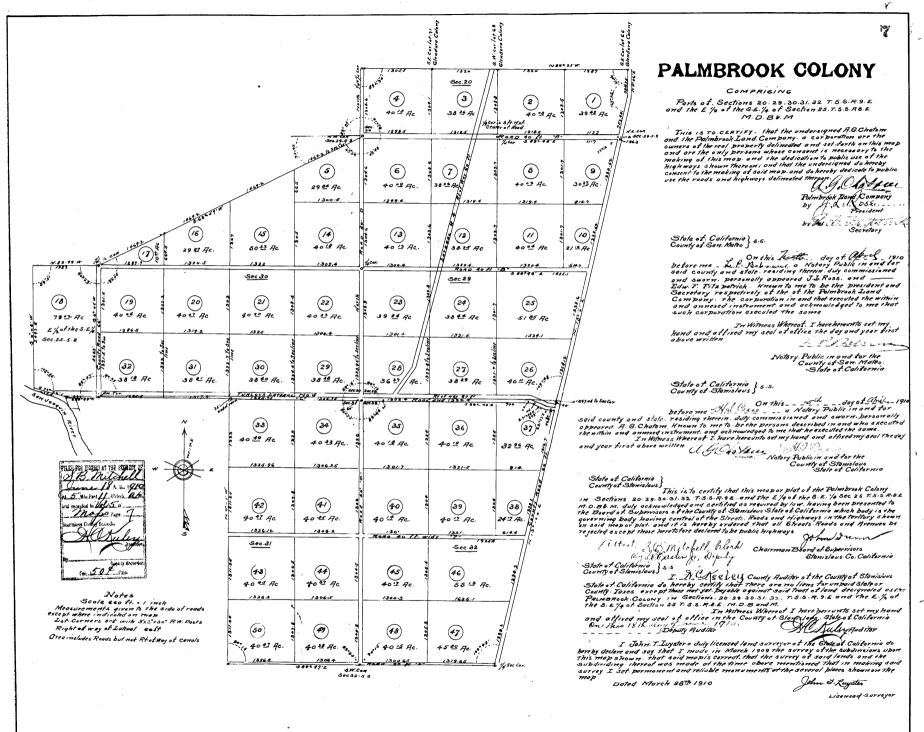
This facility will be a benefit to Stanislaus County because the communities of Keyes and Denair are part of the wastewater system the City of Turlock is improving. The City and County have completed a Maintenance Agreement in anticipation of the construction of this pipeline. The landowners that are affected by this easement have been contacted by mail notifying them of the County's intention to record the Certificate of Acceptance.

The County will file with the County's Recorder Office, a Certificate of Acceptance for the Public Utility Easement (Exhibit 3) as offered on the Palmbrook Colony Map approved by the County's Road Commissioner.

## **POLICY ISSUES:**

The Board should consider if the recommended actions are consistent with the Board's priorities of providing a safe community, a healthy community, and a well-planned infrastructure system.





v	1325.	1304.4	1301.4	1321-4	/524./	<del>&gt;</del>
25 07 4.	line Seelin	To sech	b Seelin	steline		
/322	30 Hc.	29 8 8 Da	28 8 37 Ac.	38 29 Ac	26	<i>;</i> }//
C.	TURLOCK LATERAL		Sec29 /	Rf of way 60 ft	40 " Ac. 1, 18.	
35 ndot	joan de la company de la compa	Sec 3	Sec 32 ) (	5 89°- 48'E	5.71° 42.73	30.
:	33) 8 40 49 Ac 8	(34)	35	36	37)	0 11
		4033 Ac. 8	40'4 Ac	40'9 Ac	3296 AC	a
Ē	/325.96	/306.25	1301.7	/32/.5	914	S

 Recording Requested By: PUBLIC WORKS DEPARTMENT When Recorded Mail To: Public Works Department 1010 10<sup>th</sup> Street, Suite 3500 Modesto, Ca. 95354

Attn: Larry Fontana

Stanislau	s, County	Record	ler	
Lee Lundr	igan Co Re	ecorder	Office	
			2566-0	טי
Tuesday,	MAR 10,	2009	15:55:11	.00
Ttl Pd	\$0.00		Nbr-00026875	

For recorders use only

CERTIFICATE OF ACCEPTANCE AND CONSENT TO RECORDATION

(Below for deeds or instruments conveying title) MAIL TAX STATEMENTS TO PARTY SHOWN:\_\_

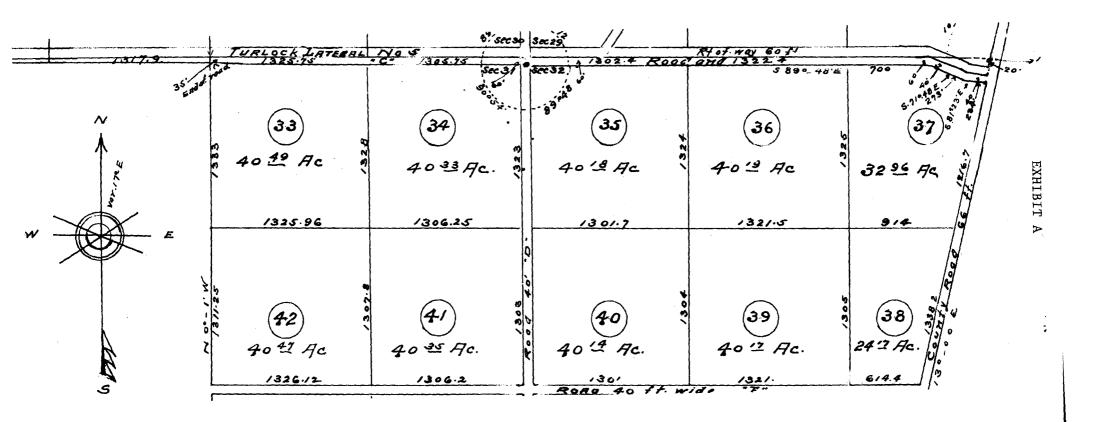
## CERTIFICATE OF ACCEPTANCE AND CONSENT TO RECORDATION

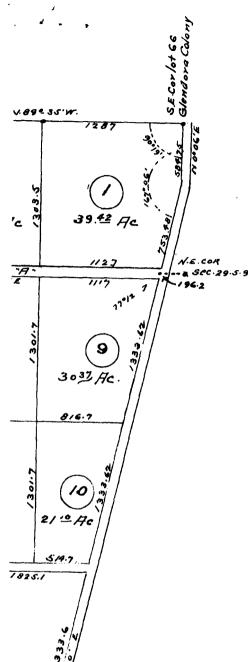
This is to certify that the interest in real property as offered by A. G. Chatom and the Palmbrook Land Company, (Exhibit "B") a Corporation, on the Palmbrook Colony Map as recorded in Book 5 of Maps, Page 7 dated June, 18<sup>th</sup> 1910 to the County of Stanislaus a political corporation and/or governmental agency, hereby accepts Road "C" known as Harding Road lying along the north line of Lots 33-37 of said Map as designated on Exhibit "A", as a <u>Public Utility Easement</u> by the undersigned officer or agent on behalf of the Board of Supervisors of the County of Stanislaus, pursuant to authority conferred by resolution of the Board of Supervisors of the County of Stanislaus adopted on May 12, 1998 in accordance with the provisions of Government Code Section 27281, and the grantee consents to recordation thereof by its duly authorized officer.

Matt Machado, Road Commissioner of Stanislaus County, State of California

By: Matt shill

Dated: 3-10-09





397-08 to Sec Car

## PALMBROOK COLONY

COMPRISING

Ports of. Sections 20. 29.30.31.32 T. 5.8. R.9. E and the E 1/2 of the S.E. 1/4 of Section 25.7.5 S. R.B.E. M. D. B & M

This is to certify - that the undersigned A.G.Chatom and the Palmbrook Land. Company a corporation are the owners of the real property delineated and set forth on this map and are the only persons whose consent is necessary to the making of this map and the dedication to public use of the highways shown thereon; and that the undersigned do hereby consent to the making of soid map and do hereby dedicate to public use the roods and highways delineated therean.

> Palmbrook Bond Company 4 A 1/ 0651.

by Med . /

Salaha Jang Albahar Salah Sala Secretary

\_ - doy of ame \_\_ 1910

State of California \ County of Son. Mateo }

before me - L. P. Belinant a Notary Public in and for said county and state residing therein duly commissioned and sworn, personally appeared J.I. Ross, and Edw. F. Filz potrick . Hnown to me to be the president and Secretary respectively of the of the Polmbrook Land Company the corporation in and that executed the within and annexed instrument and acknowledged to me that such corporation execuled the same

In Witness Whereof. I have hereunto set my Hand and affixed my seal of office the day and year first obove written I I was to the said the said

> Notary Public in and for the County of Son. Moteo. State of California

State of California } s.s.

before me Al Cano o Notory Public in and for soid county and state. residing therein. duty commissioned and sworn bersonally oppeared A. O. Chotom Known to me to be the persons described in and who executed the within and annexed instrument. and acknowledged to me that he executed the same.

In Witness Where of I. have hereunto set my hand and affixed my seal the day

and year first above written

Chatter.

Notary Public in and for the County of Stanislaus